1 MAPS, PLANS AND SCHEMES OF THE NOMINATED PROPERTY

Annex 1 – Maps, plans and schemes of the Nominated Property

1 MAPS, PLANS AND SCHEMES OF THE NOMINATED PROPERTY

Annex 1 – Maps, plans and schemes of the Nominated Property

1.1 GENERAL MAPS

The list of the main maps of the Nominated Property:

- 001 Map showing the location of the Property proposed in the State Party
- 002 General map of the Nominated Property and its Buffer Zone
- 003 General map of the Nominated Property in the context of areas subject to special protection regimes under the heritage management and nature conservation
- 004 Map of the boundary of the Nominated Property showing the plots of land general overview of the sequence of the detailed maps
- 004.01 Map of the Nominated Property boundary with the plots of land, Map Sheet 1
- 004.02 Map of the Nominated Property boundary with the plots of land, Map Sheet 2
- 004.03 Map of the Nominated Property boundary with the plots of land, Map Sheet 3
- 004.04 Map of the Nominated Property boundary with the plots of land, Map Sheet 4

1.2 SPECIFIC PLANS, MAPS AND SCHEMATIC PLANS OF THE NOMINATED PROPERTY

List of specific plans, maps and schematic plans of the Nominated Property:

005 - Schematic maps of functional and landscape compositions of the Nominated Property:

- 005.01 Schematic map of the functional use of the Nominated Property divided into forests, woodland, pastures, grassland and arable land
- 005.02 Schematic map of tree vegetation at the Nominated Property
- 005.03 Schematic map of the road network including driveways and lanes in the landscape of the Nominated Property
- 005.04 Schematic map of the water bodies and watercourses composition at the Nominated Property
- 005.05 Schematic map of the avenues, alleys and lines of trees at the Nominated Property and their hierarchy in the landscape composition
- 005.06 Schematic plan of the composition axes of the Nominated Property

006 – Schematic maps of the Nominated Property in the history and different style periods contributing to its multilayer composition:

- 006.01 Map documenting the relationship between the current area of the Nominated Property and its area in 1771
- 006.02 Schematic map of late Baroque landscape before 1830; afterwards the Nominated Property was modified in the Classicist style
- 006.03 Schematic map of the Classicist landscape of the Nominated Property influenced by the Age of Enlightenment after 1830
- 006.04 Present state of the Landscape for Breeding of Carriage Horses at Kladruby nad Labem
- 006.05 Schematic outline of the historic and style layers of the Nominated Property

007 - Schematic maps of the Nominated Property historic development in each period:

- 007.01 Schematic map of the Nominated Property from 1764 to 1767 based on the First Military Mapping
- 007.02 Schematic map of the Nominated Property in 1835
- 007.03 Schematic map of the Nominated Property from 1852 to 1853 based on the Second Military Mapping
- 007.04 Schematic map of the Nominated Property in 1920
- 007.05 Schematic map of the Nominated Property in 2017

1.3 HISTORICAL MAPS AND PLANS OF THE NOMINATED PROPERTY

Contents

List of historic maps and plans of the Nominated Property:	74
1 Oldest maps of the Nominated Property	77
2 Maps and plans from the 18th century	81
3 Maps and plans from the 19th century	85
4 Maps and plans from the 20th century	97

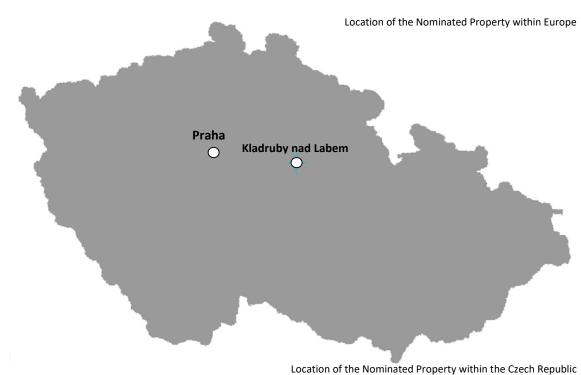
1.1 GENERAL MAPS

Annex 1 – Maps, plans and schemes of the Nominated Property

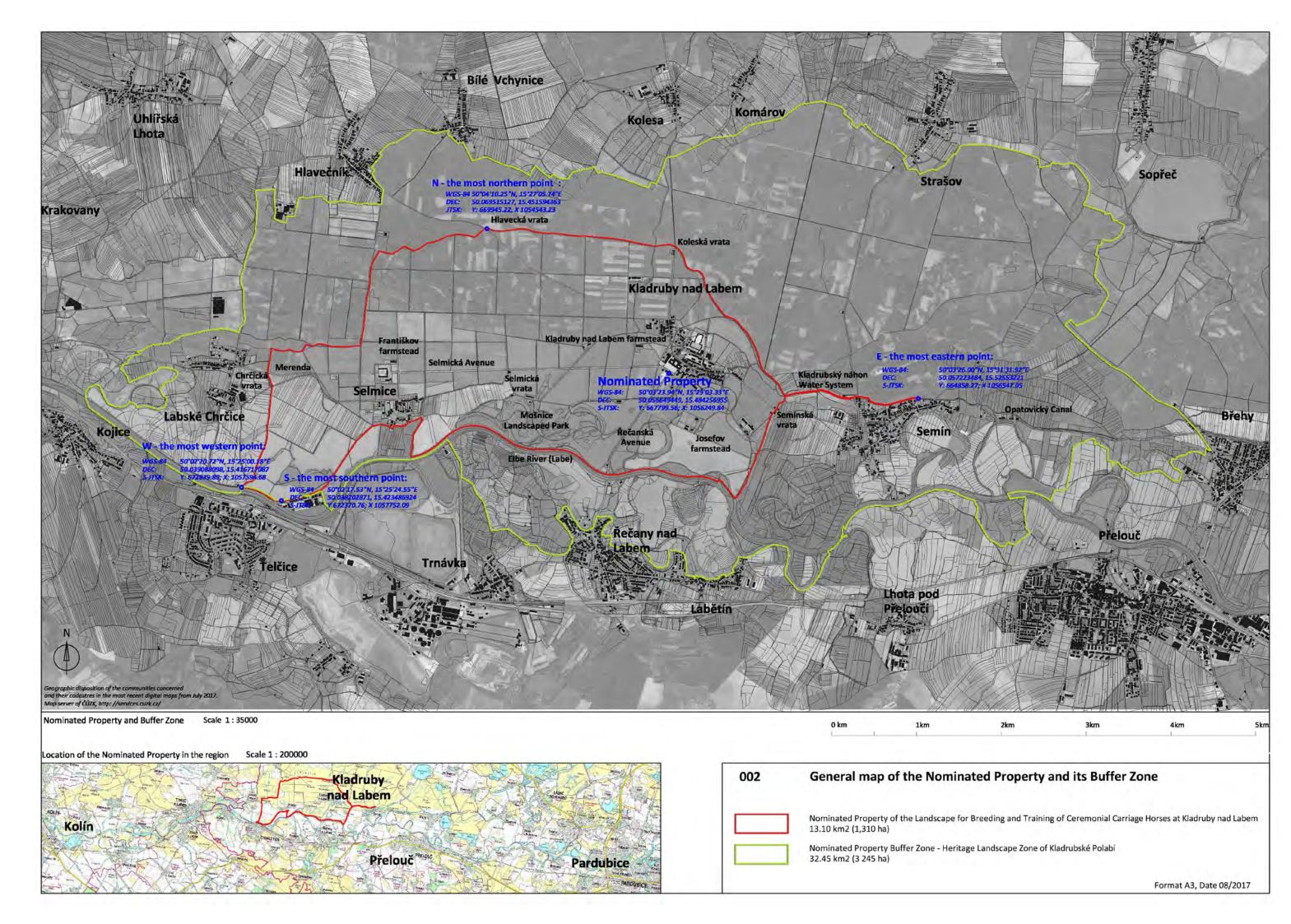
The list of the main maps of the Nominated Property:

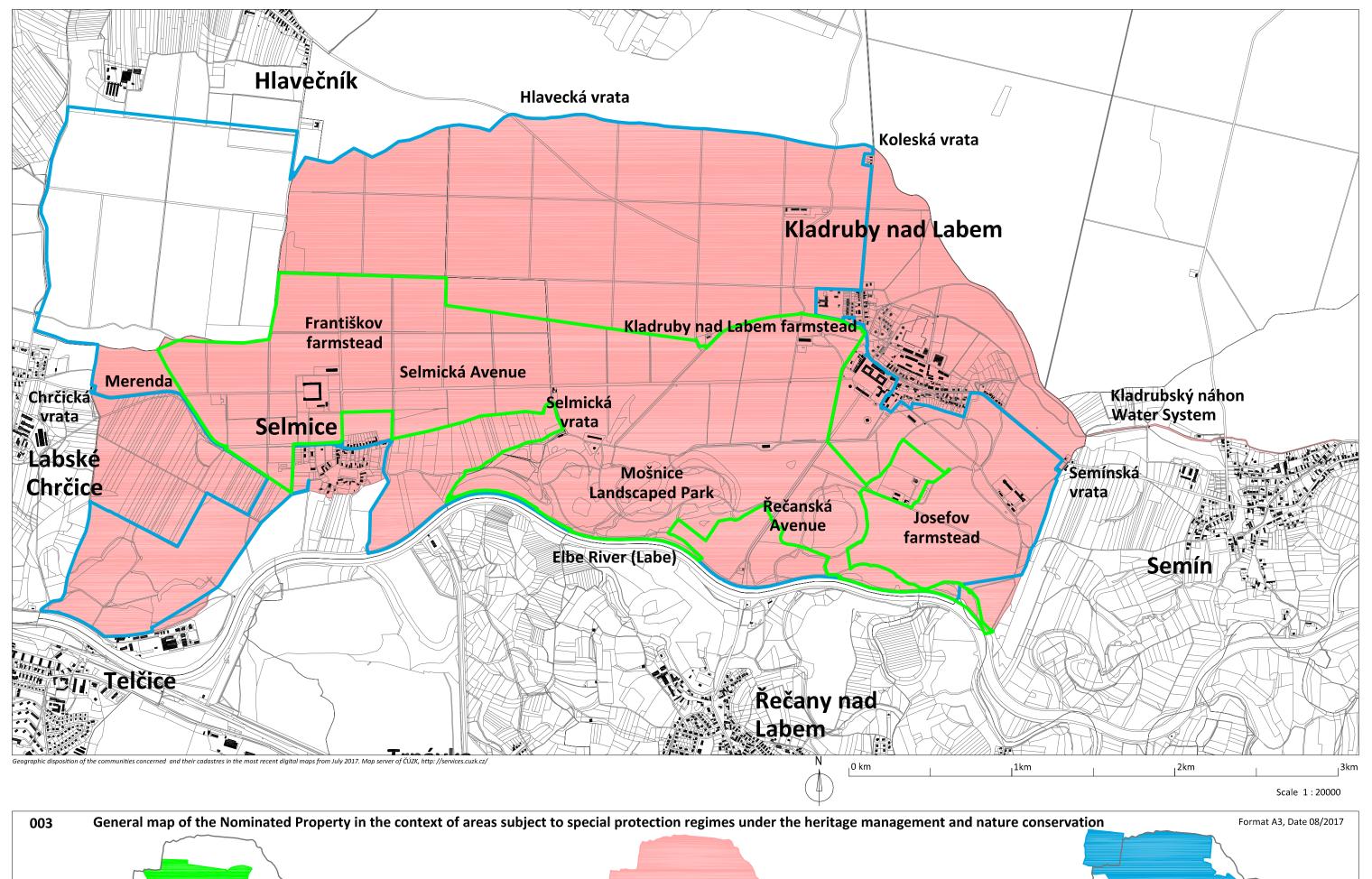
- 001 Map showing the location of the Property proposed in the State Party
- 002 General map of the Nominated Property and its Buffer Zone
- 003 General map of the Nominated Property in the context of areas subject to special protection regimes under the heritage management and nature conservation
- 004 Map of the boundary of the Nominated Property showing the plots of land general overview of the sequence of the detailed maps
- 004.01 Map of the Nominated Property boundary with the plots of land, Map Sheet 1
- 004.02 Map of the Nominated Property boundary with the plots of land, Map Sheet 2
- 004.03 Map of the Nominated Property boundary with the plots of land, Map Sheet 3
- 004.04 Map of the Nominated Property boundary with the plots of land, Map Sheet 4

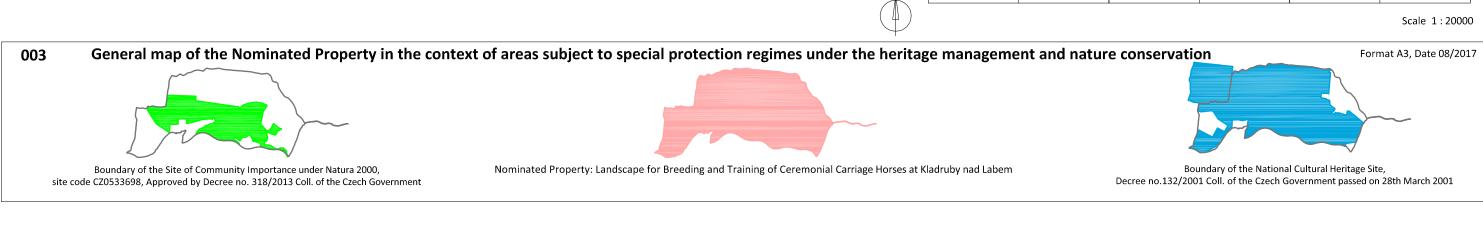


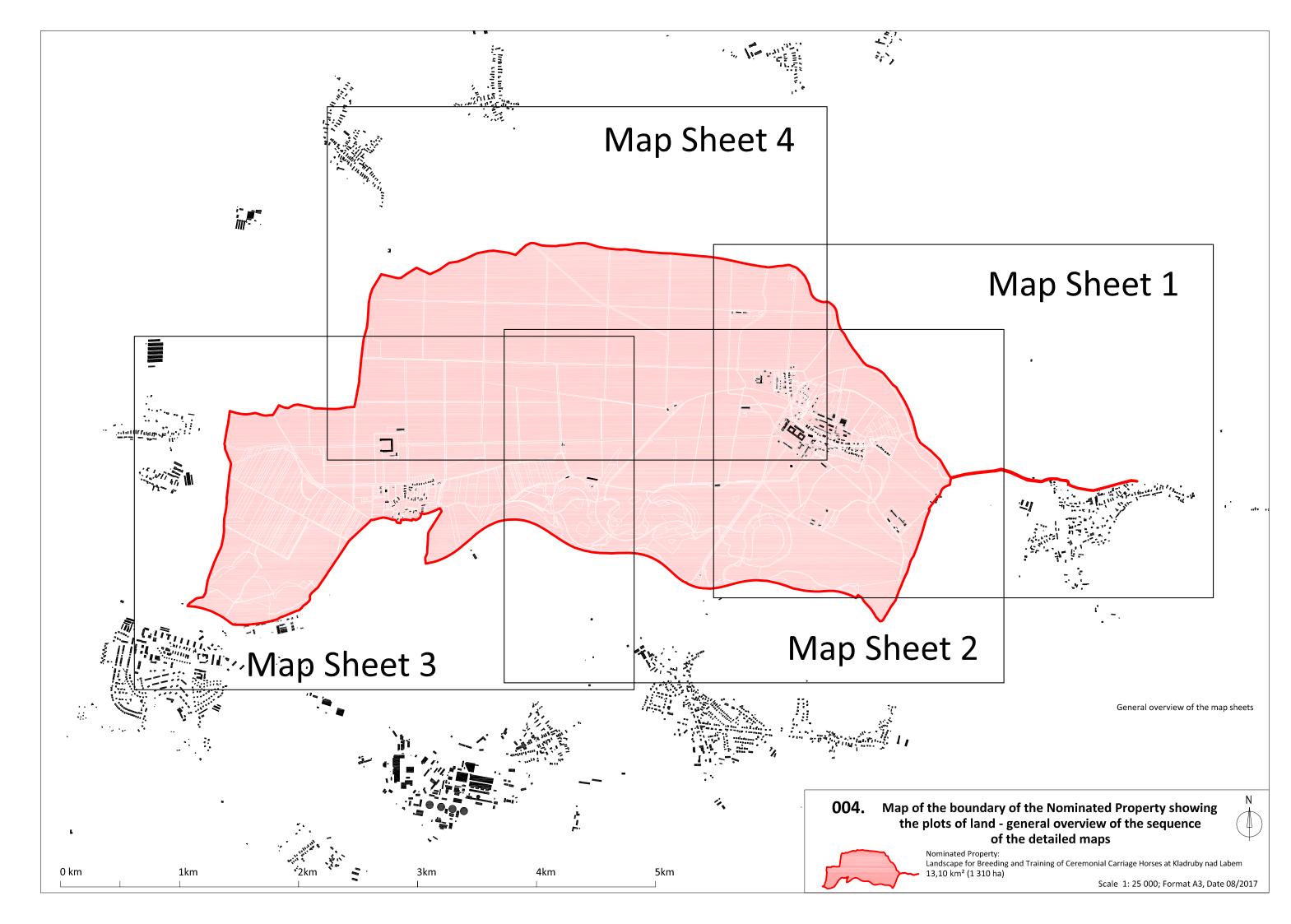


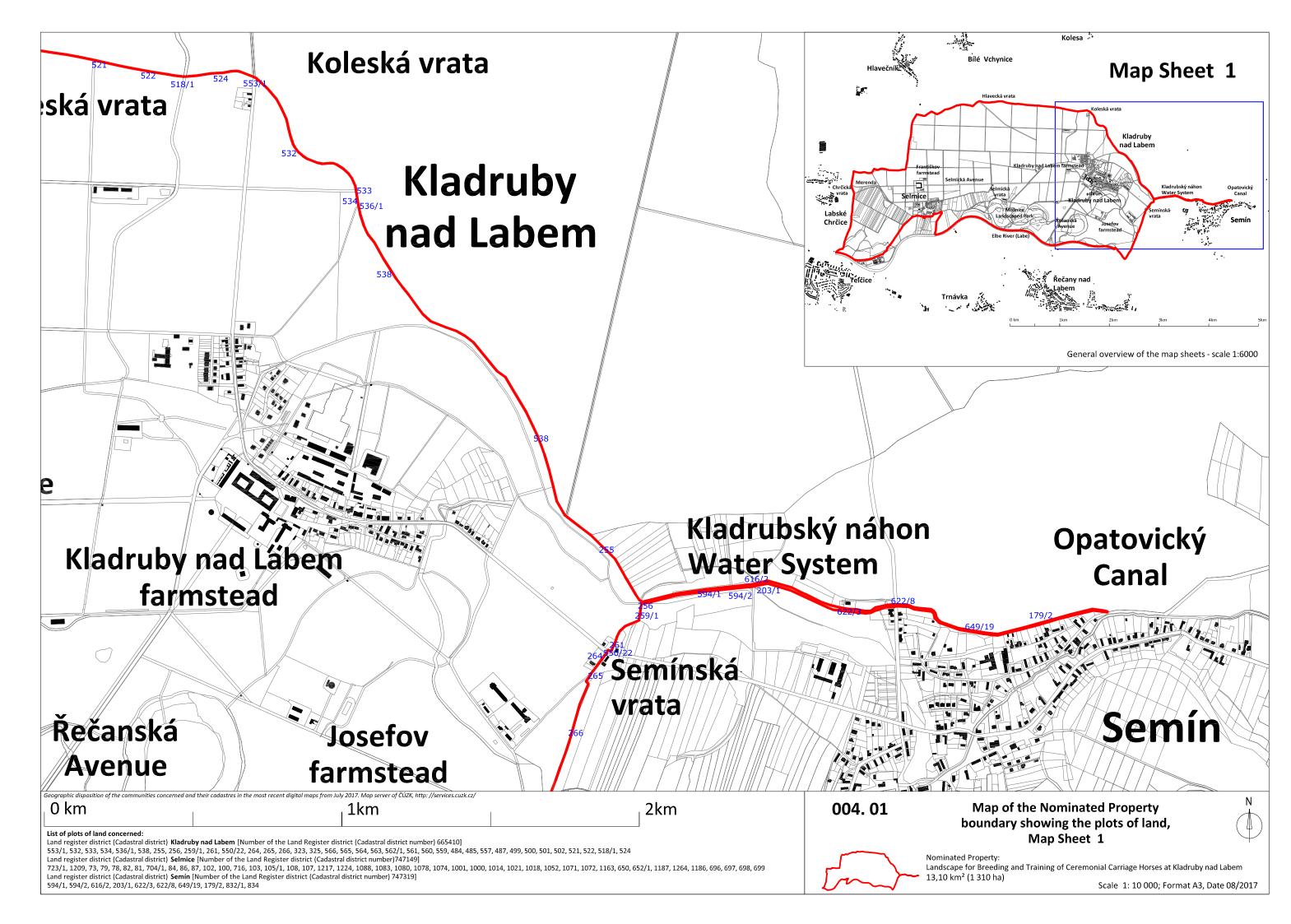
Location of the Nominated Property within the region

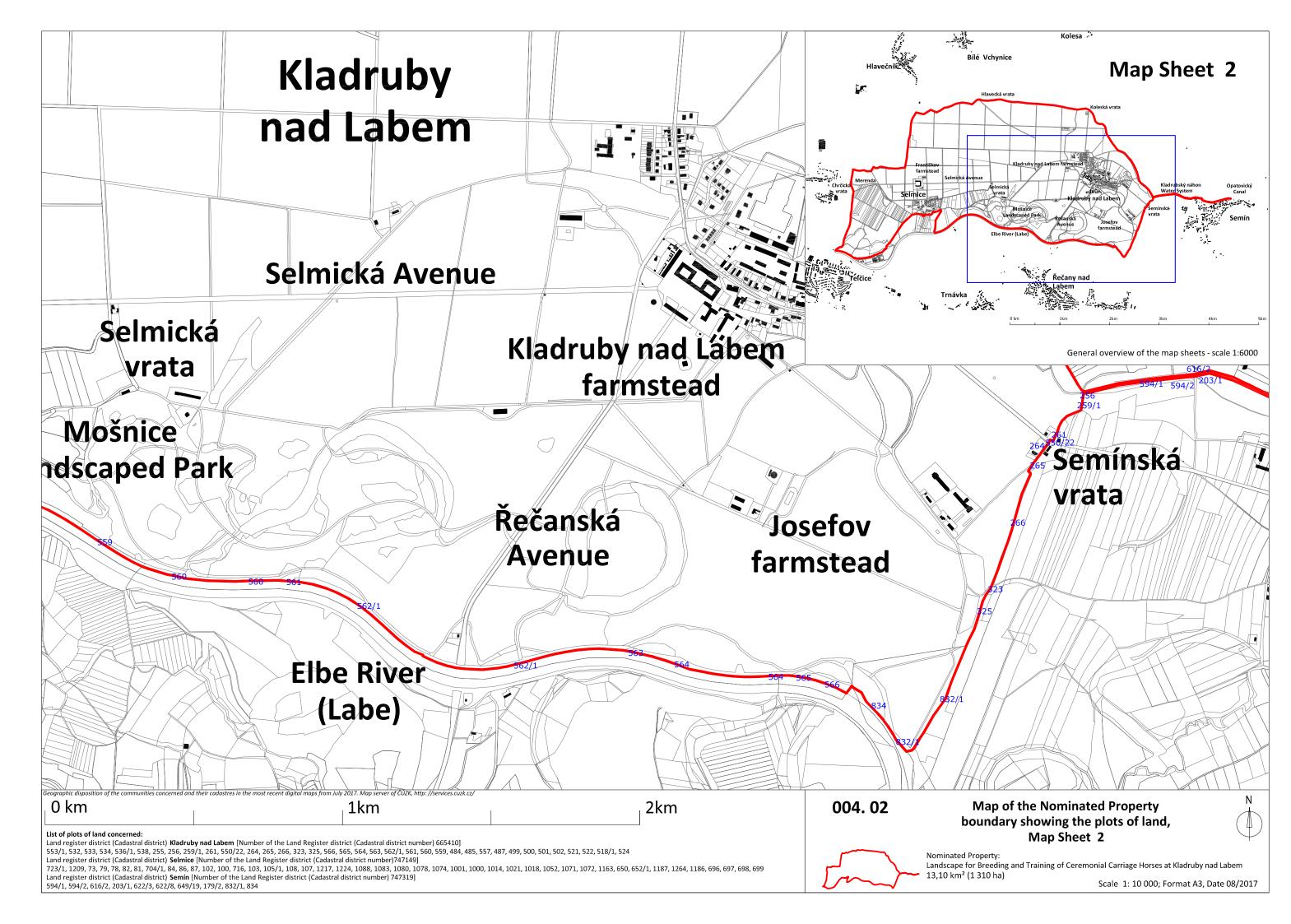


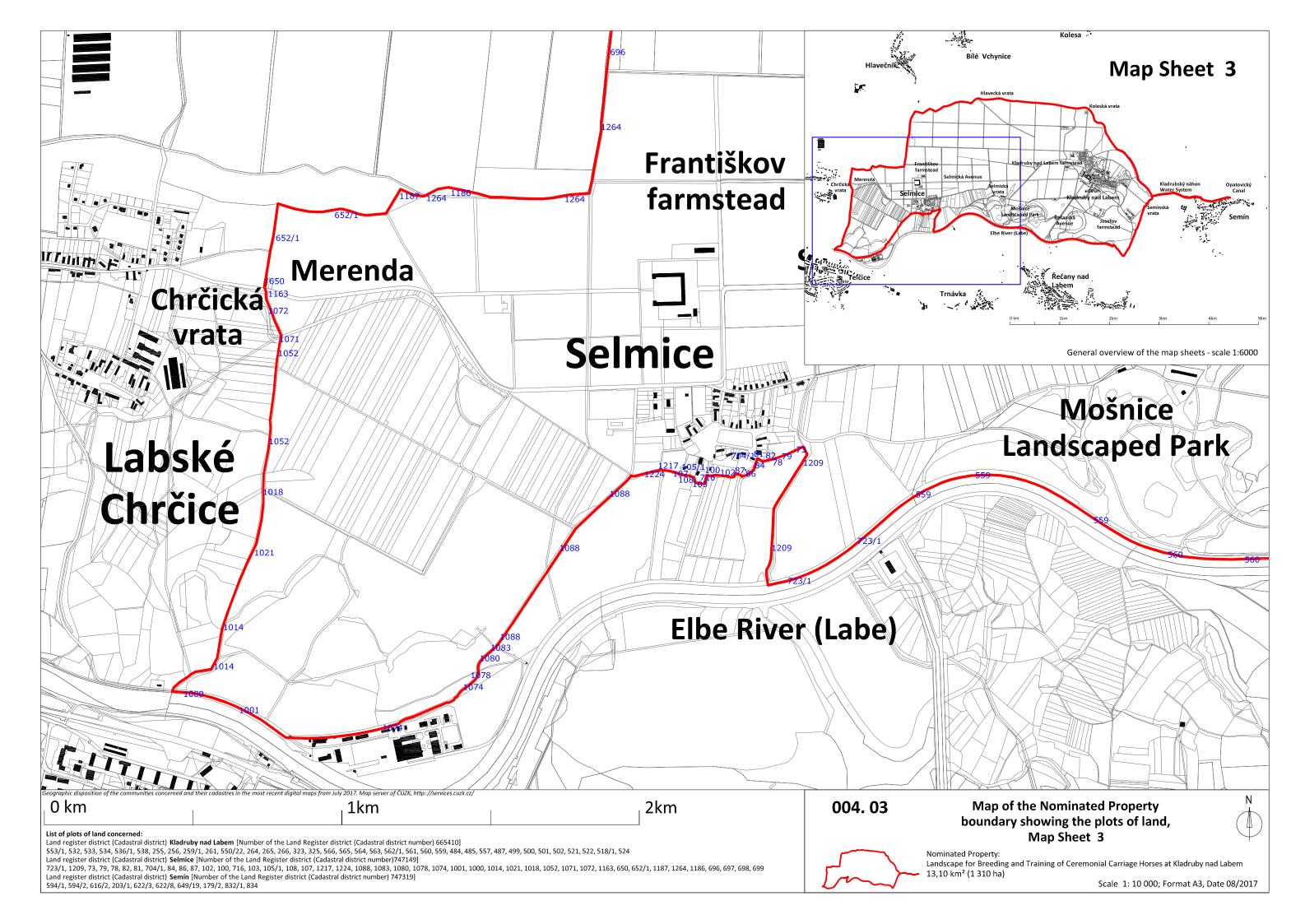


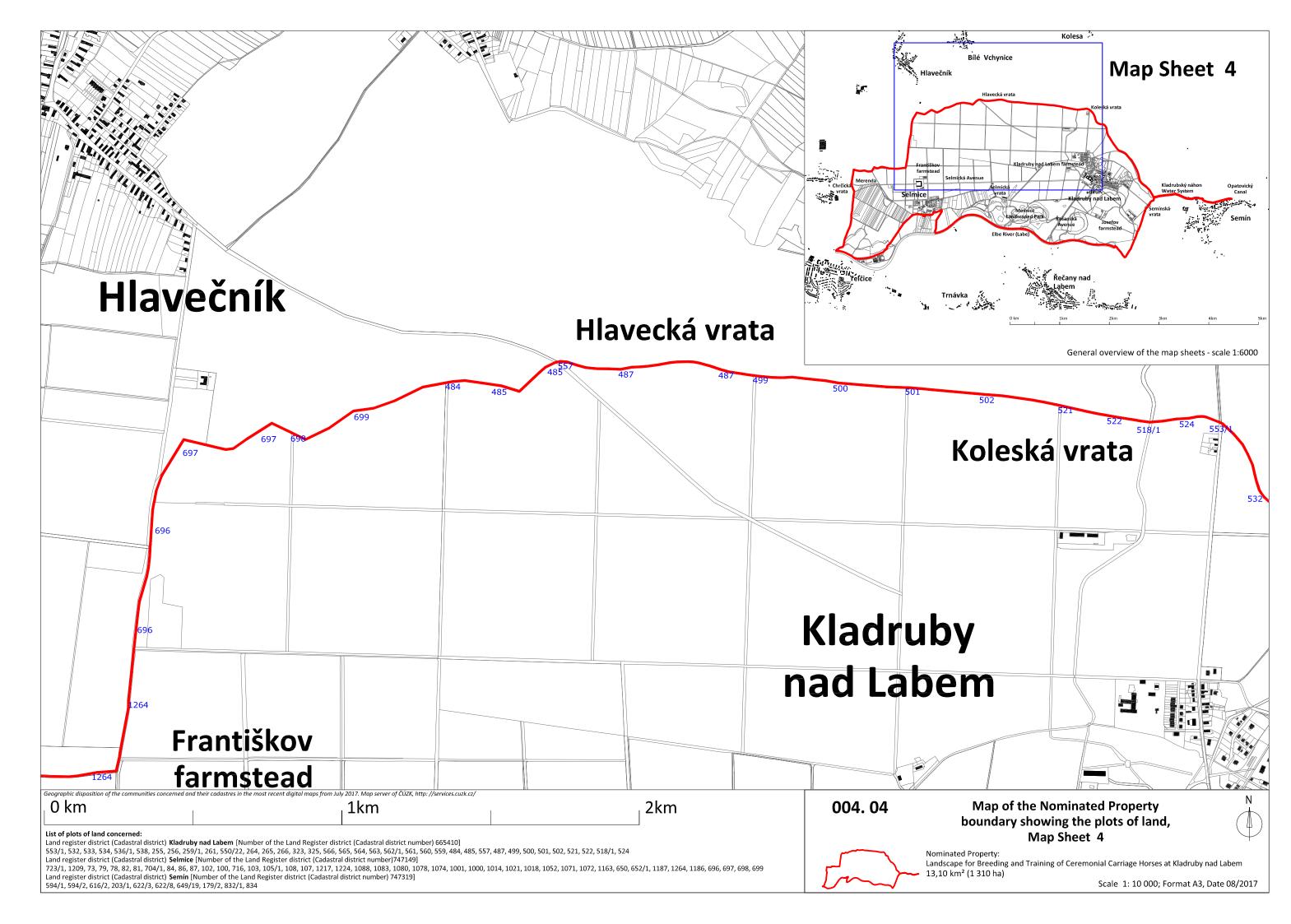












1.2
SPECIFIC PLANS, MAPS
AND SCHEMATIC PLANS
OF THE NOMINATED PROPERTY

Annex 1 – Maps, plans and schemes of the Nominated Property

List of specific plans, maps and schematic plans of the Nominated Property:

005 – Schematic maps of functional and landscape compositions of the Nominated Property:

- 005.01 Schematic map of the functional use of the Nominated Property divided into forests, woodland, pastures, grassland and arable land
- 005.02 Schematic map of tree vegetation at the Nominated Property
- 005.03 Schematic map of the road network including driveways and lanes in the landscape of the Nominated Property
- 005.04 Schematic map of the water bodies and watercourses composition at the Nominated Property
- 005.05 Schematic map of the avenues, alleys and lines of trees at the Nominated Property and their hierarchy in the landscape composition
- 005.06 Schematic plan of the composition axes of the Nominated Property

006 – Schematic maps of the Nominated Property in the history and different style periods contributing to its multilayer composition:

- 006.01 Map documenting the relationship between the current area of the Nominated Property and its area in 1771
- 006.02 Schematic map of late Baroque landscape before 1830; afterwards the Nominated Property was modified in the Classicist style
- 006.03 Schematic map of the Classicist landscape of the Nominated Property influenced by the Age of Enlightenment after 1830
- 006.04 Present state of the Landscape for Breeding of Carriage Horses at Kladruby nad Labem
- 006.05 Schematic outline of the historic and style layers of the Nominated Property

007 - Schematic maps of the Nominated Property historic development in each period:

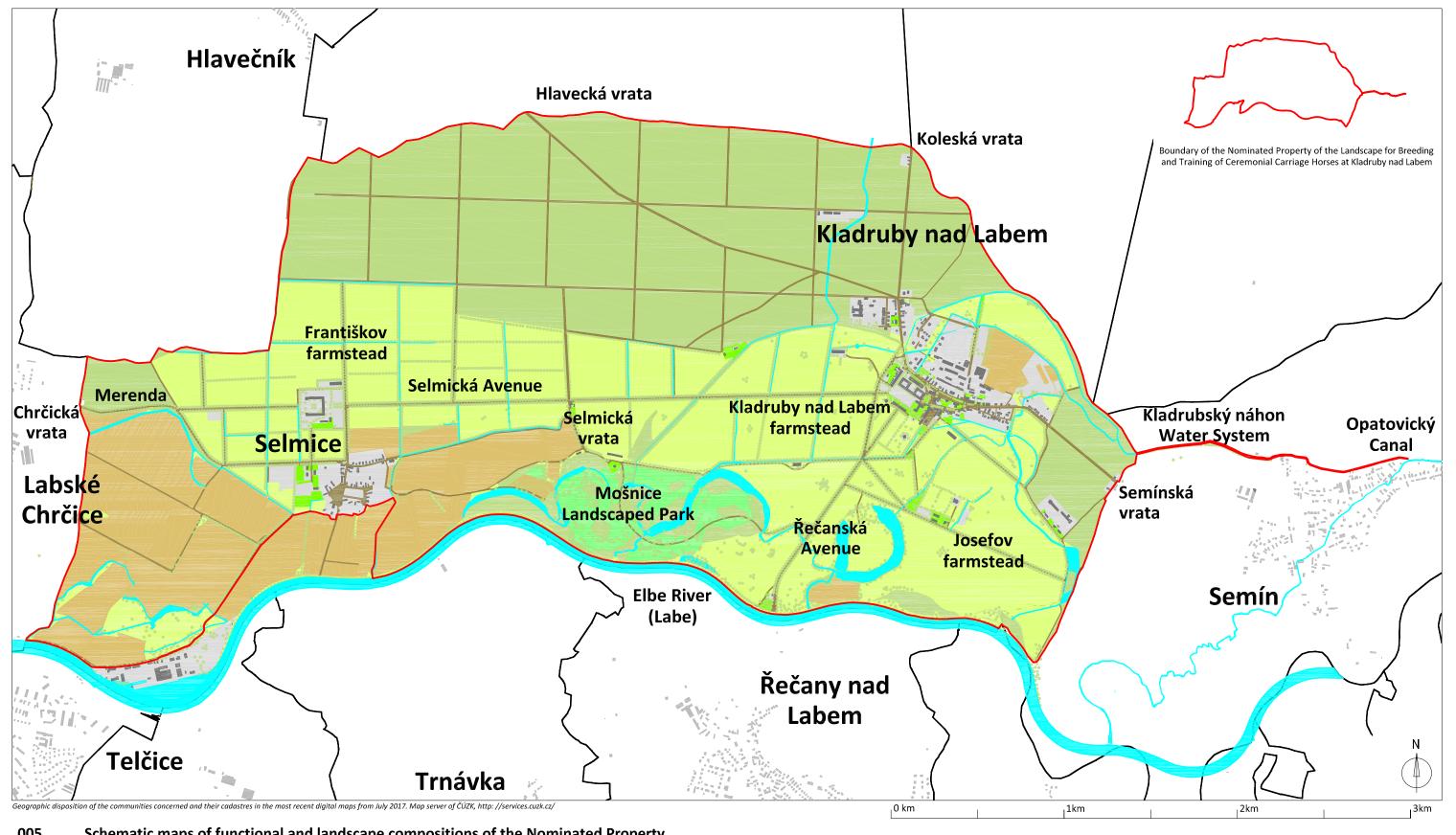
- 007.01 Schematic map of the Nominated Property from 1764 to 1767 based on the First Military Mapping
- 007.02 Schematic map of the Nominated Property in 1835
- 007.03 Schematic map of the Nominated Property from 1852 to 1853 based on the Second Military Mapping
- 007.04 Schematic map of the Nominated Property in 1920
- 007.05 Schematic map of the Nominated Property in 2017

SCHEMATIC MAPS OF FUNCTIONAL AND LANDSCAPE COMPOSITIONS OF THE NOMINATED PROPERTY

Annex 1 – Maps, plans and schemes of the Nominated Property

List of schematic plans of functional and landscape components of the Nominated Property:

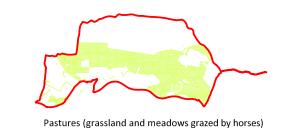
- 005.01 Schematic map of the functional use of the Nominated Property divided into forests, woodland, pastures, grassland and arable land
- 005.02 Schematic map of tree vegetation at the Nominated Property
- 005.03 Schematic map of the road network including driveways and lanes in the landscape of the Nominated Property
- 005.04 Schematic map of the water bodies and watercourses composition at the Nominated Property
- 005.05 Schematic map of the avenues, alleys and lines of trees at the Nominated Property and their hierarchy in the landscape composition
- 005.06 Schematic plan of the composition axes of the Nominated Property



Schematic maps of functional and landscape compositions of the Nominated Property
Schematic map of the functional use of the Nominated Property divided into forests, woodland, pastures, grassland and arable land 005 005.01

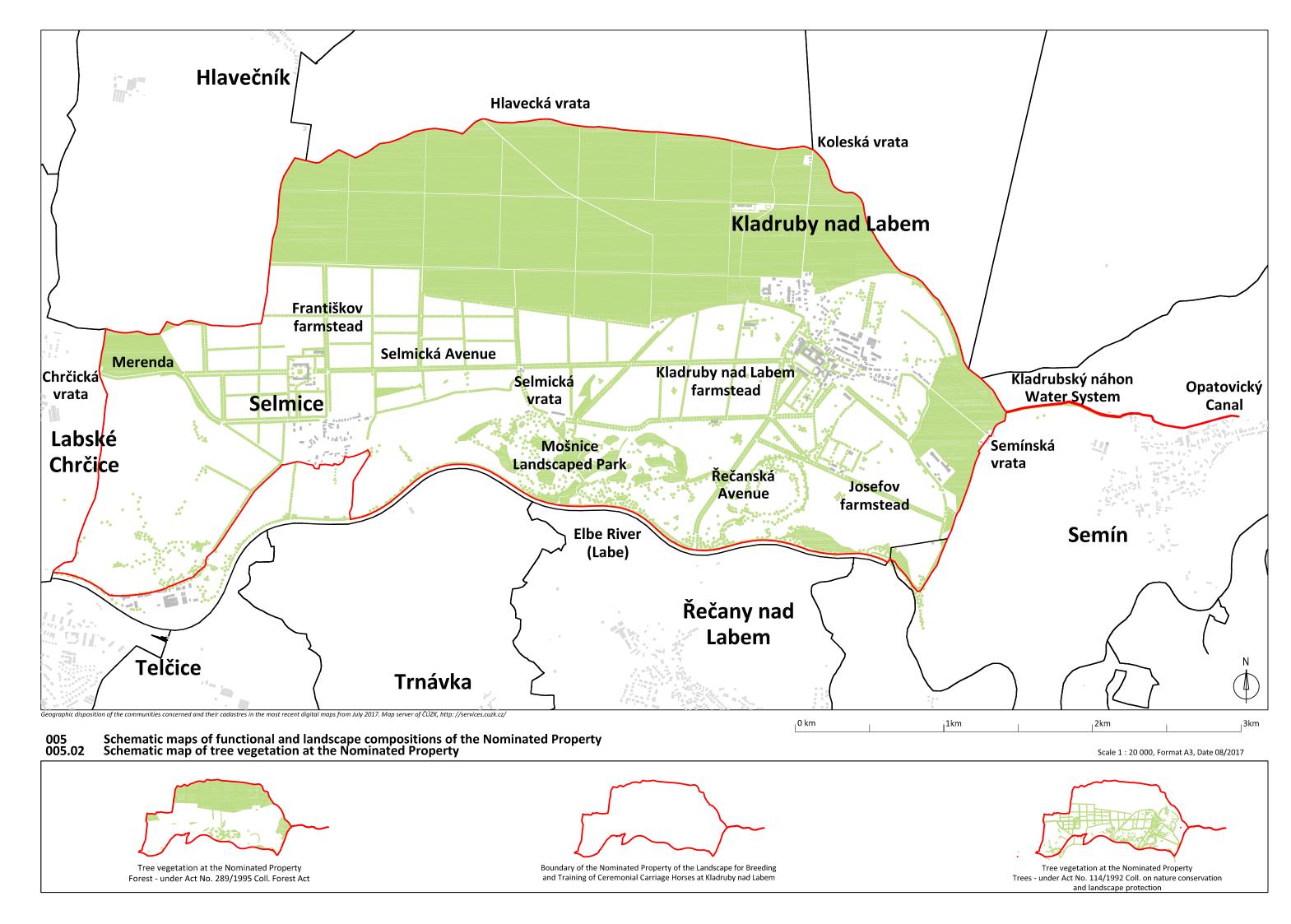
Scale 1: 20 000, Format A3, Date 08/2017

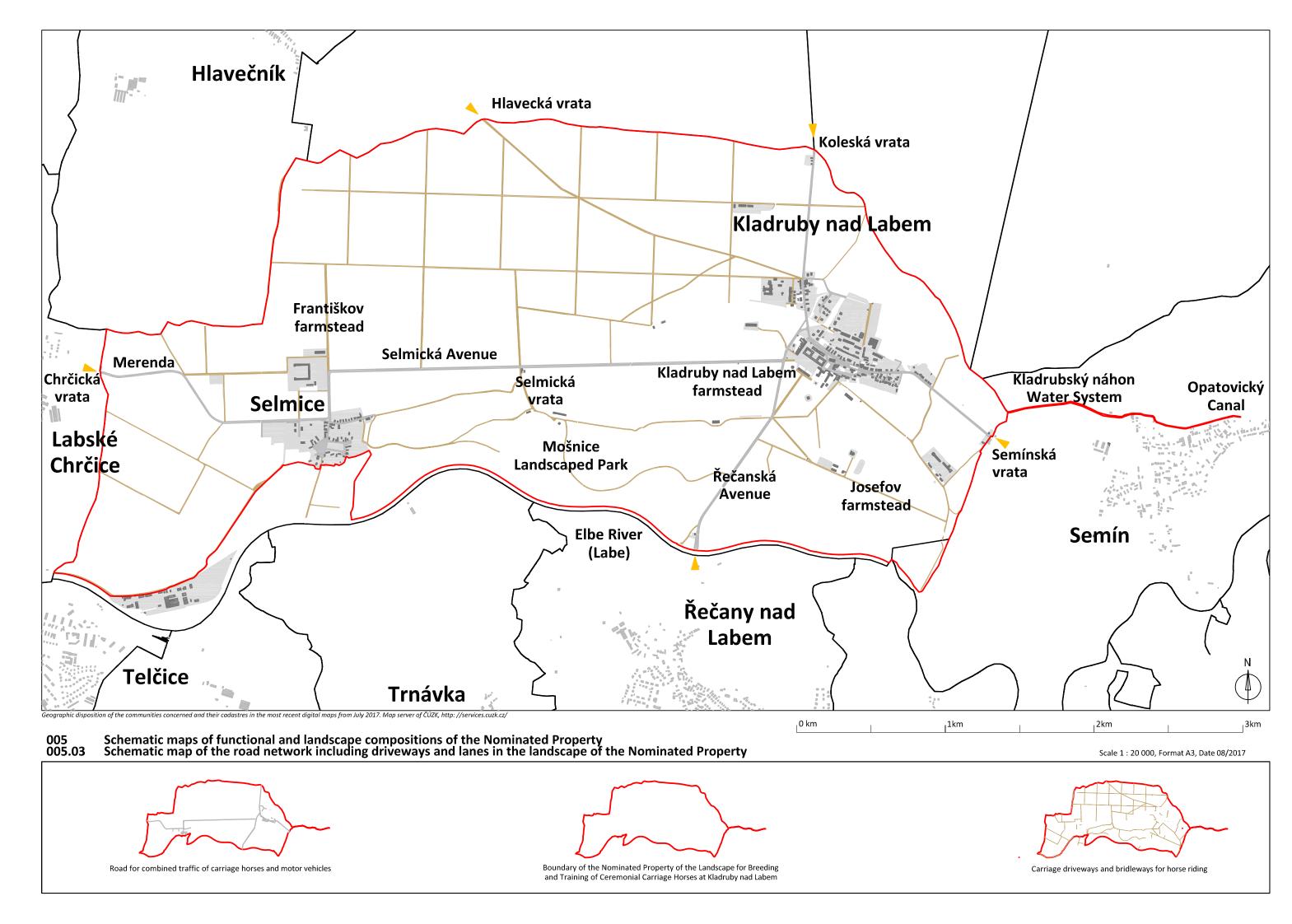


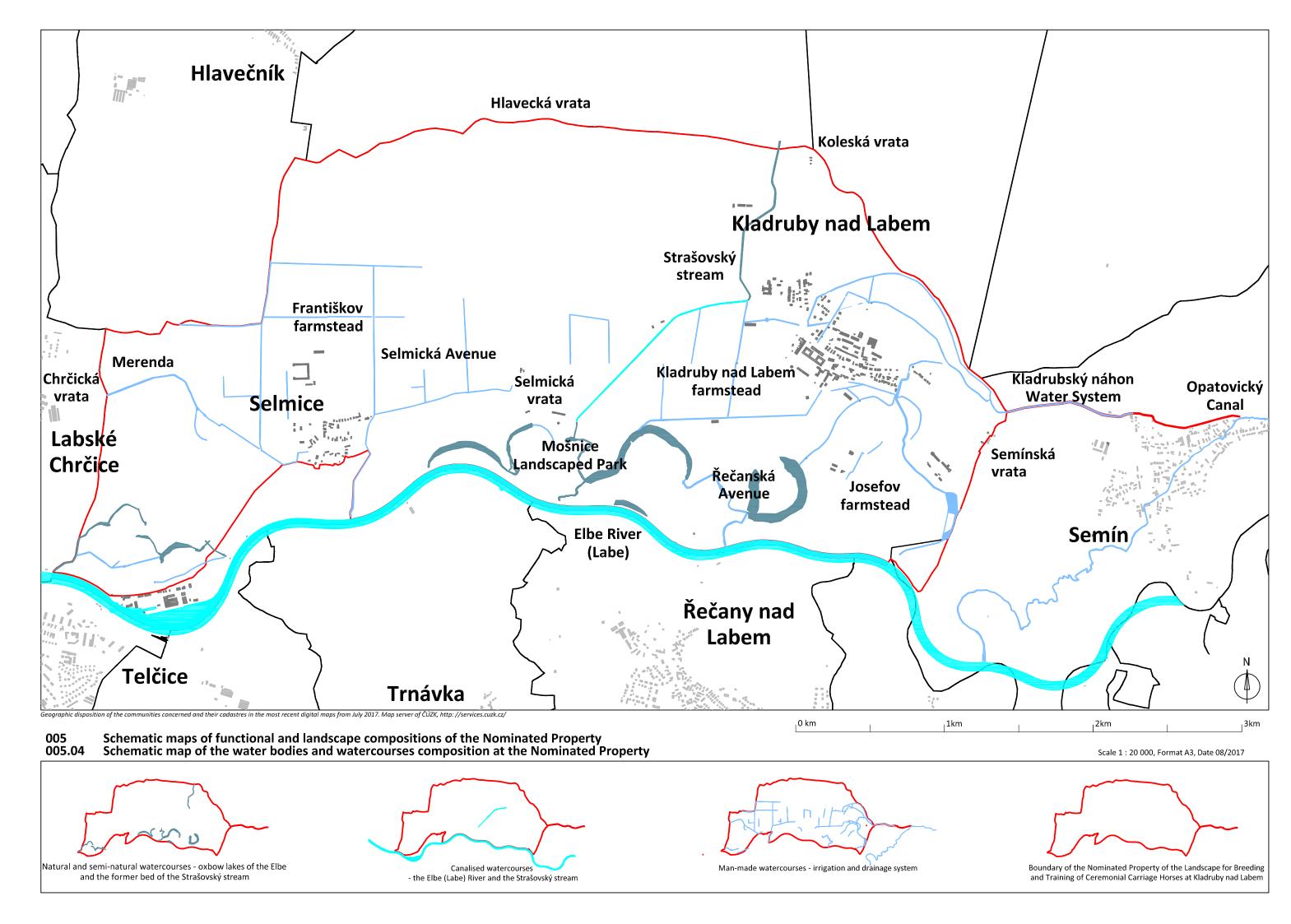


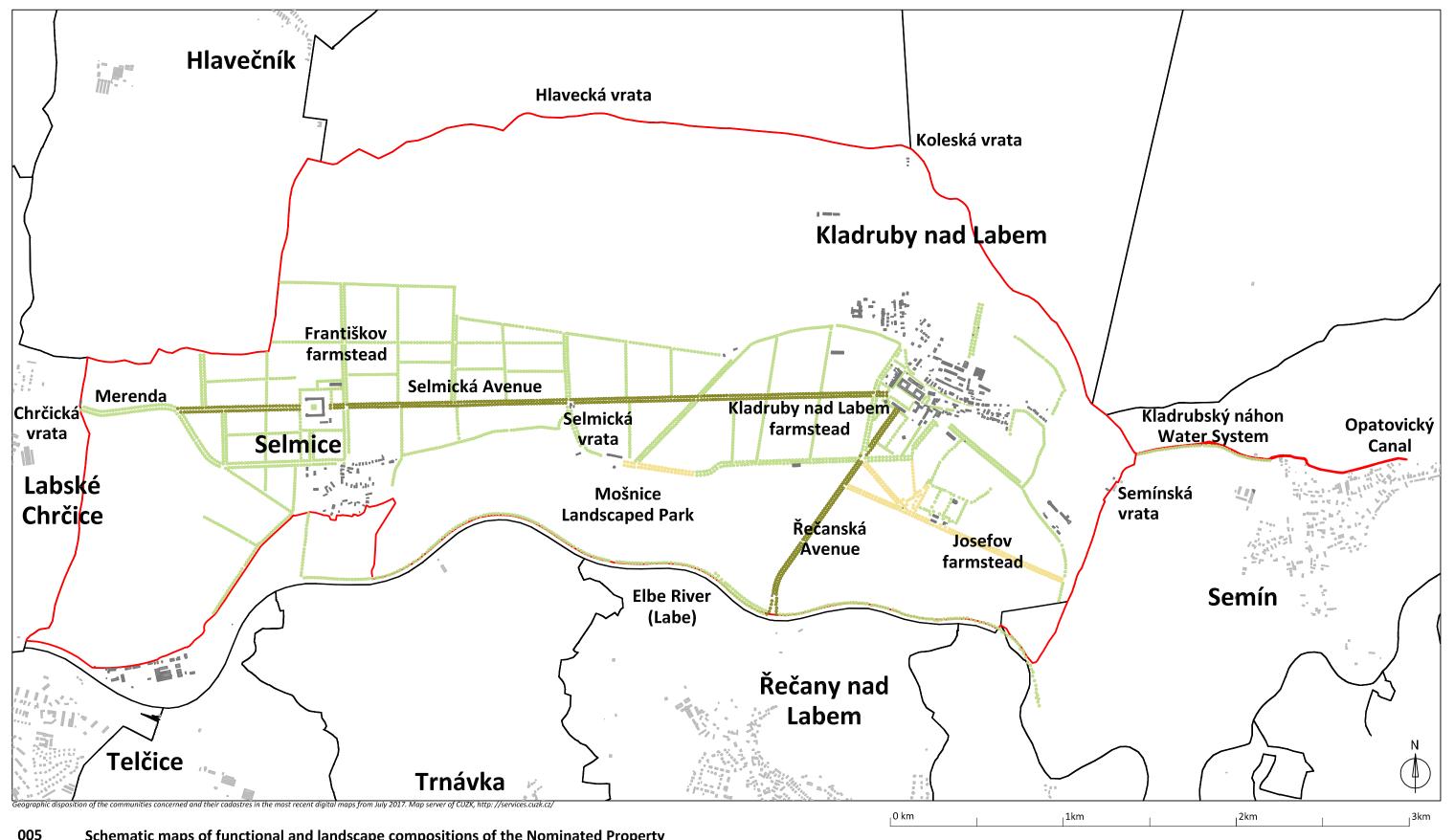












O05 Schematic maps of functional and landscape compositions of the Nominated Property
O05.05 Schematic map of the avenues, alleys and lines of trees at the Nominated Property and their hierarchy in the landscape composition

Scale 1: 20 000, Format A3, Date 08/2017



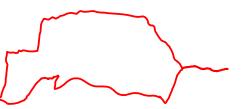
Class I Avenues - two lines of trees, one at each side of the avenues forming the main compostion axes and roads, more than 20 metres tall, alleys with one tree species



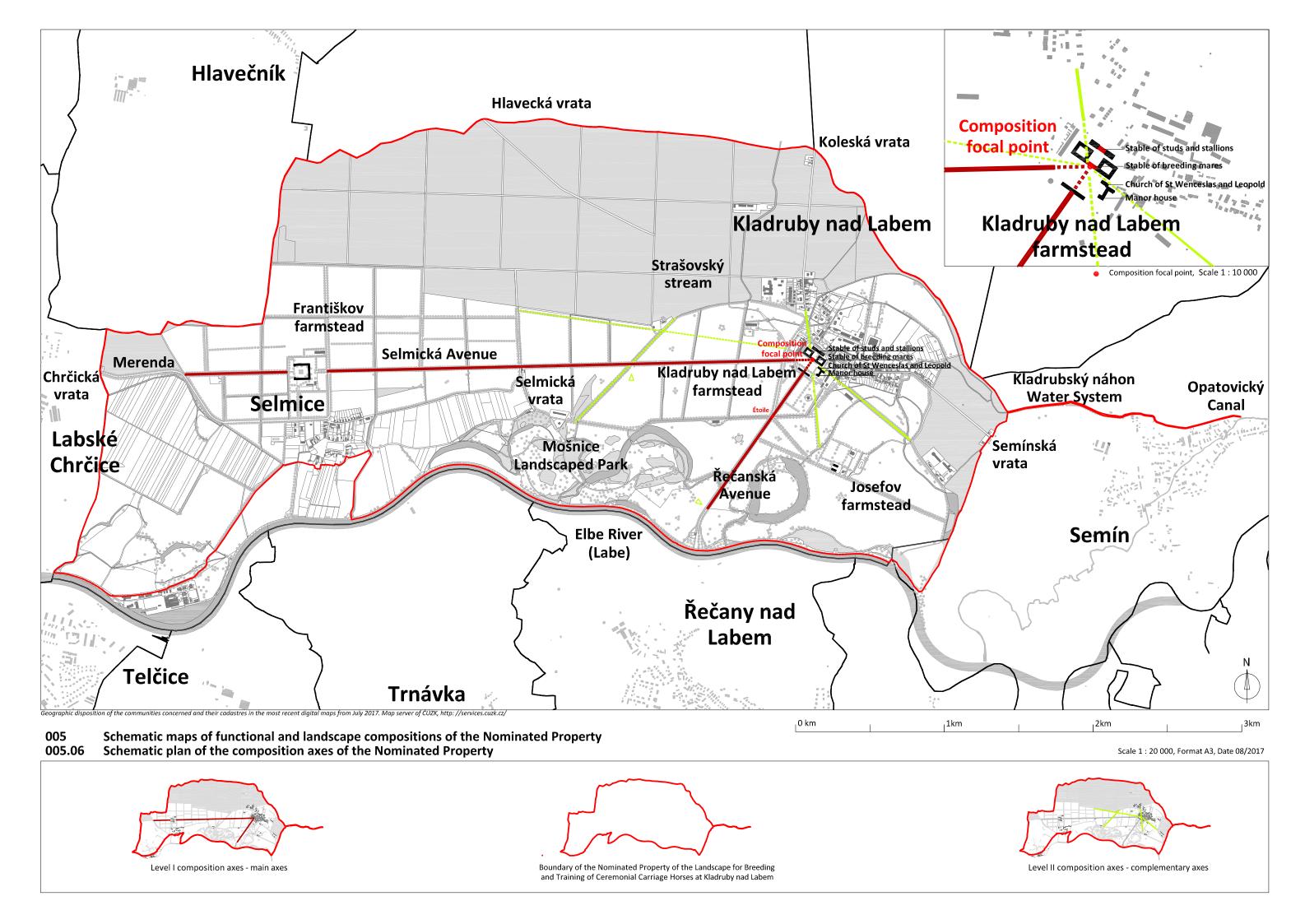
Class II alleys - lines of trees along the roads and watercourses, more than 20 metres tall, alleys of diverse tree species



Class III alleys - alleys of old local varieties of apple trees, low, less than 10 metres, flowering, fruit producing



Boundary of the Nominated Property of the Landscape for Breeding and Training of Ceremonial Carriage Horses at Kladruby nad Labem



LANDSCAPE FOR BREEDING AND TRAINING OF CEREMONIAL CARRIAGE HORSES AT KLADRUBY NAD LABEM

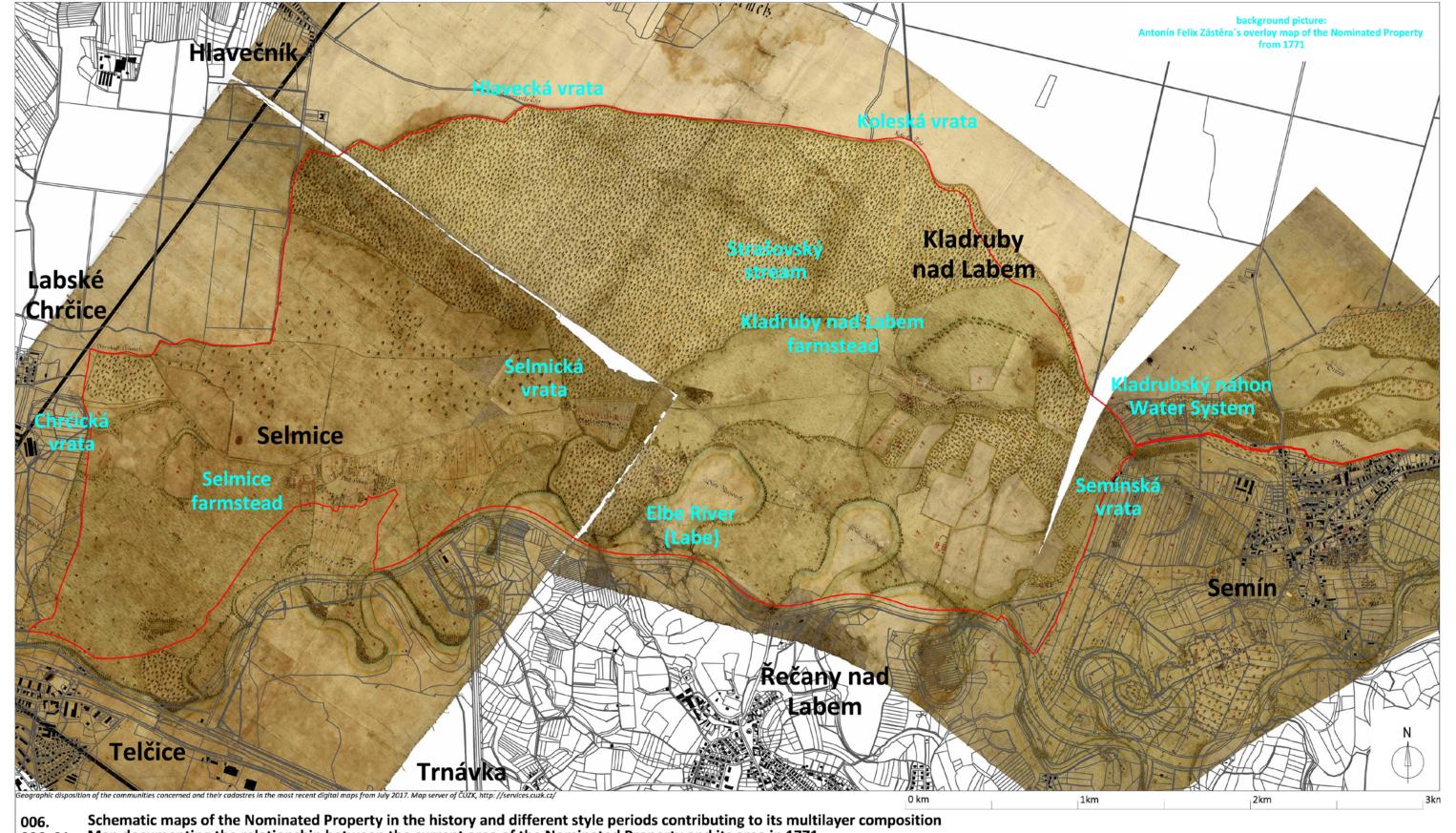
SCHEMATIC MAPS OF THE NOMINATED PROPERTY IN THE HISTORY AND DIFFERENT STYLE PERIODS CONTRIBUTING TO ITS MULTILAYER COMPOSITION

Annex 1 – Maps, plans and schemes of the Nominated Property

CZECH REPUBLIC 2018

List of schematic plans of historic layout and styles of the Nominated Property:

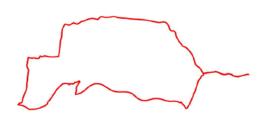
- 006.01 Map documenting the relationship between the current area of the Nominated Property and its area in 1771
- 006.02 Schematic map of late Baroque landscape before 1830; afterwards the Nominated Property was modified in the Classicist style
- 006.03 Schematic map of the Classicist landscape of the Nominated Property influenced by the Age of Enlightenment after 1830
- 006.04 Present state of the Landscape for Breeding of Carriage Horses at Kladruby nad Labem
- 006.05 Schematic outline of the historic and style layers of the Nominated Property

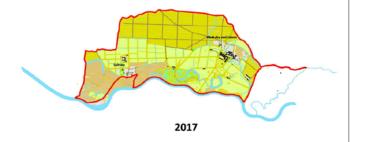


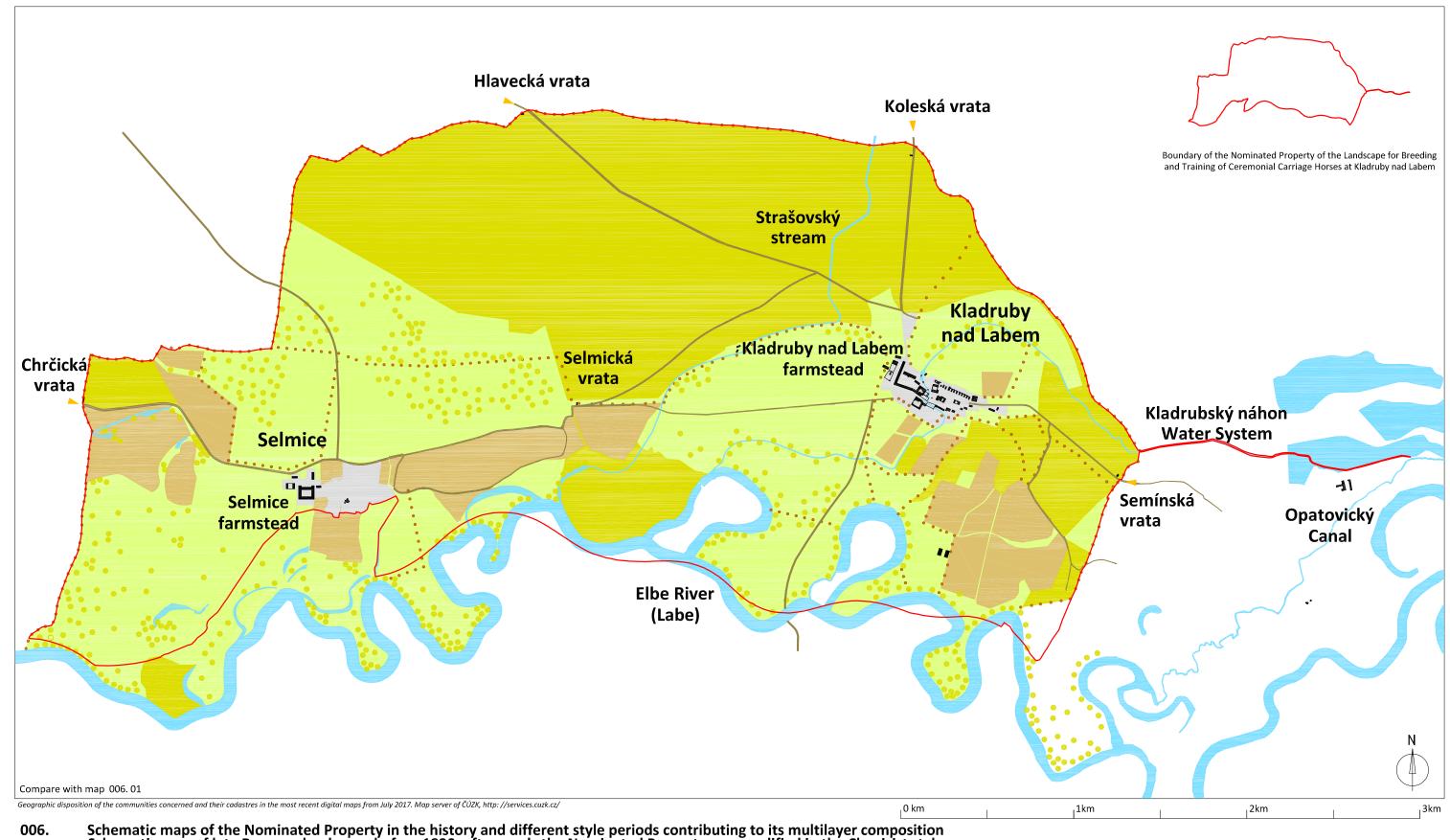
Schematic maps of the Nominated Property in the history and different style periods contributing to its multilayer composition Map documenting the relationship between the current area of the Nominated Property and its area in 1771 006.01

Scale 1: 20 000, Format A3, Date 08/2017



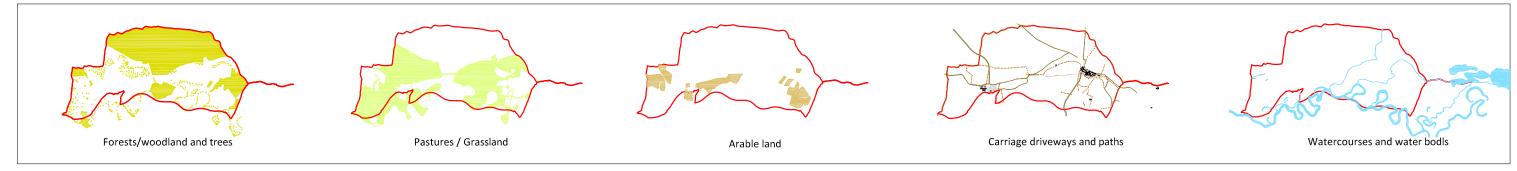


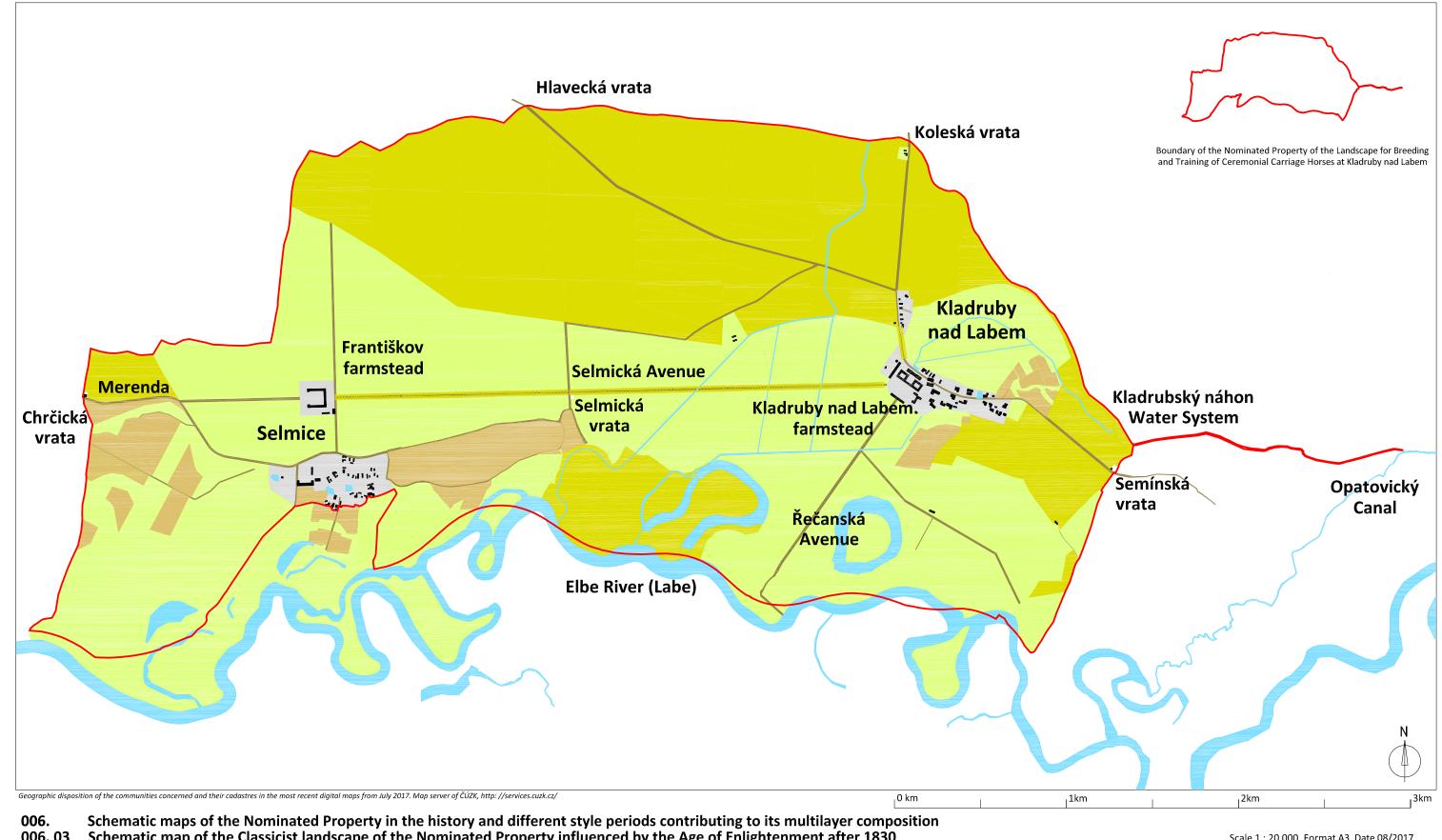




Schematic maps of the Nominated Property in the history and different style periods contributing to its multilayer composition Schematic map of late Baroque landscape before 1830; afterwards the Nominated Property was modified in the Classicist style 006. 02

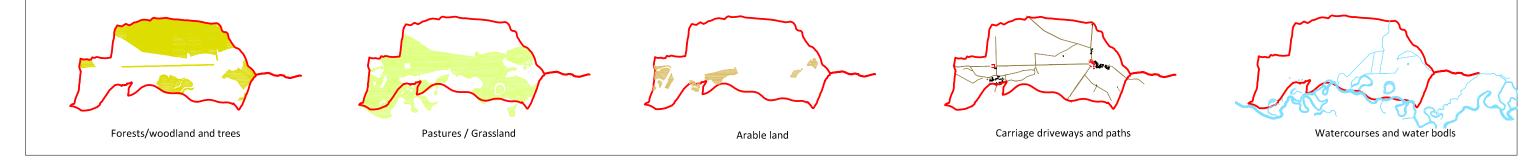
Scale 1: 20 000, Format A3, Date 08/2017

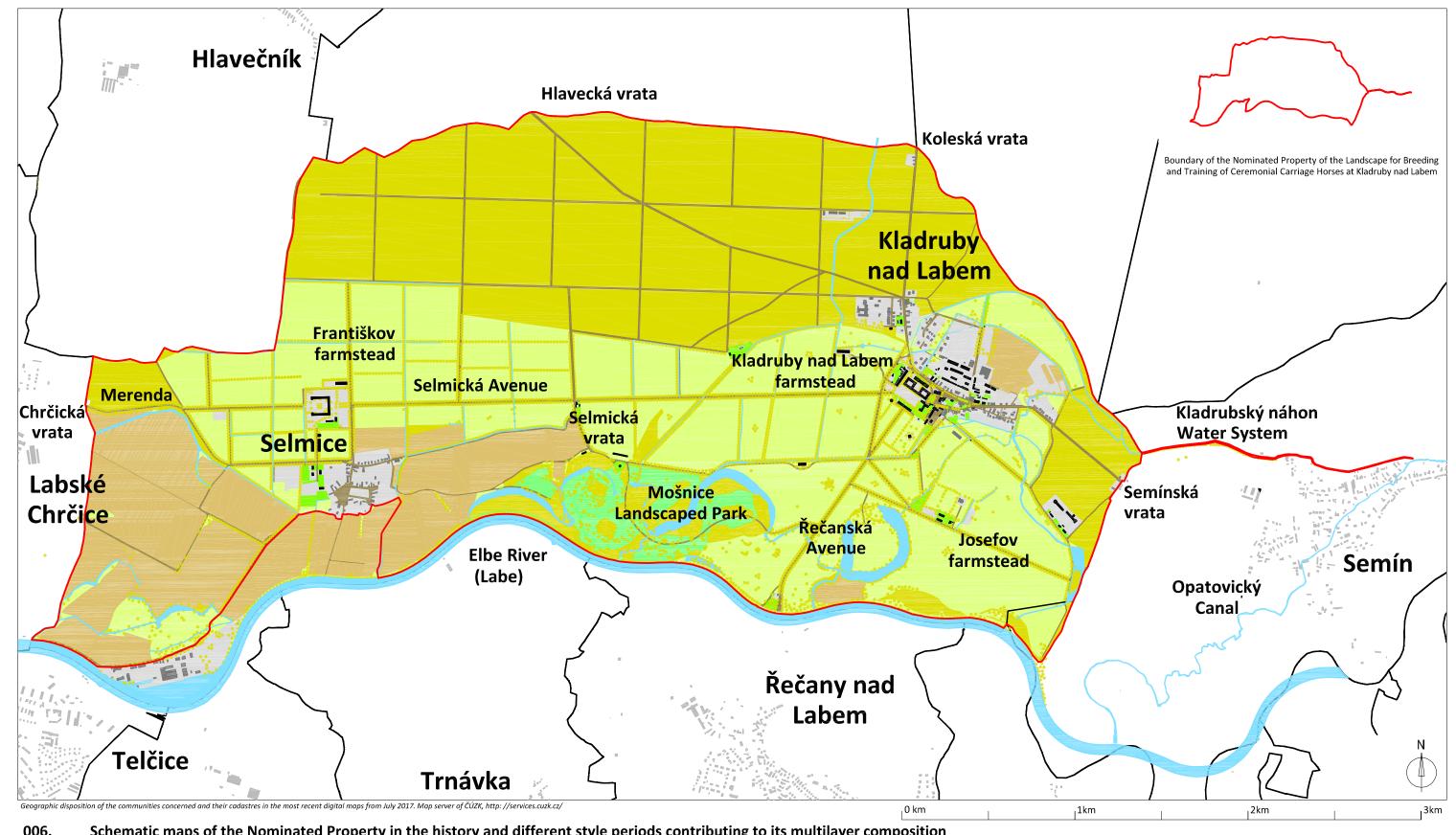




Schematic map of the Classicist landscape of the Nominated Property influenced by the Age of Enlightenment after 1830

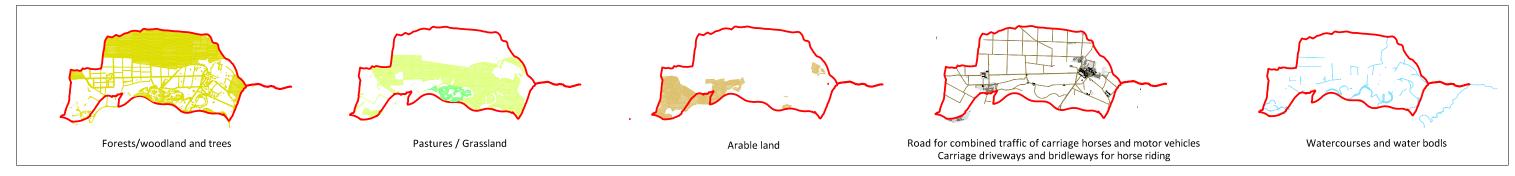
Scale 1: 20 000, Format A3, Date 08/2017

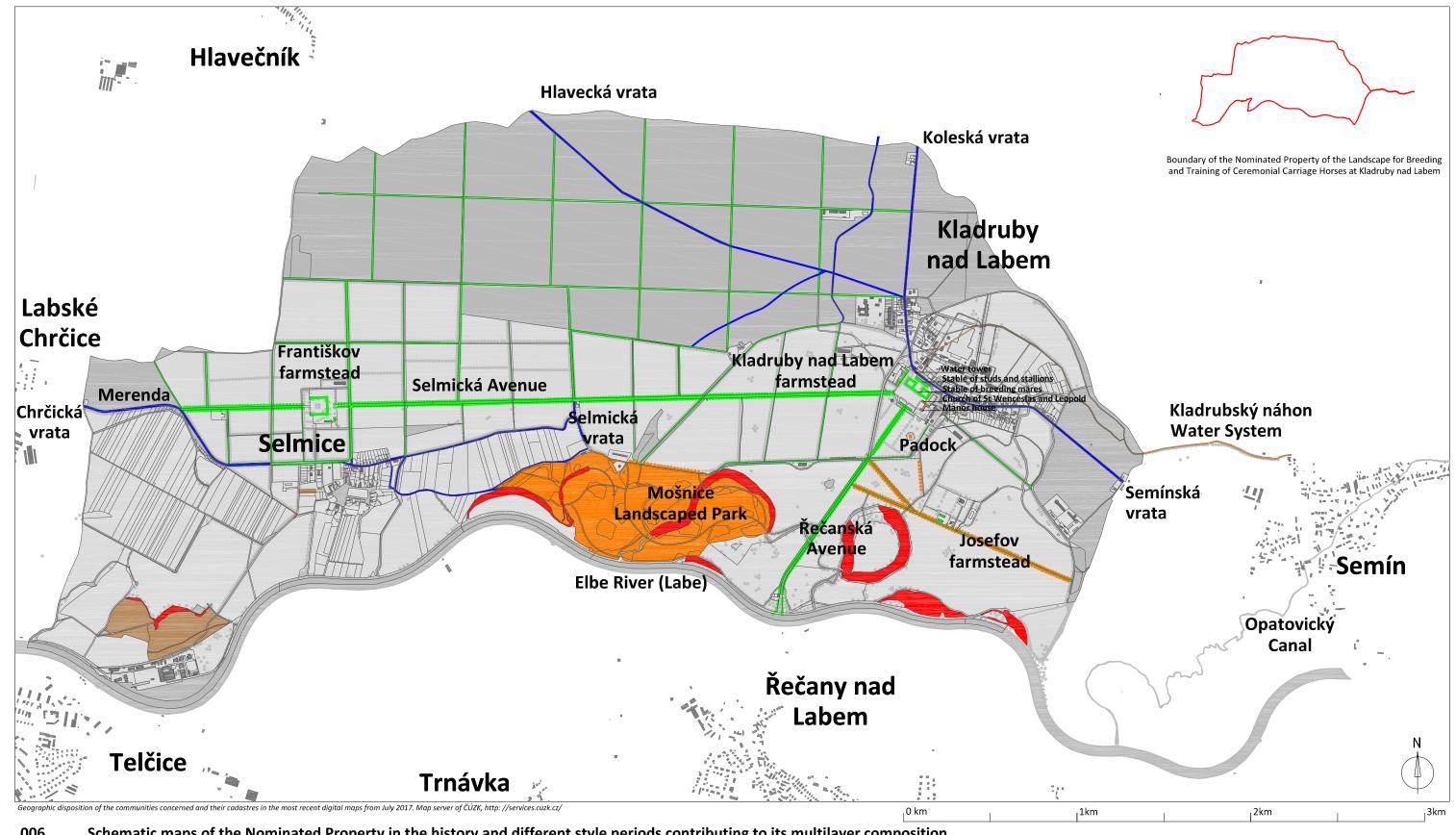




Oo6. Schematic maps of the Nominated Property in the history and different style periods contributing to its multilayer composition Present state of the Landscape for Breeding and Training of Ceremonial Carriage Horses at Kladruby nad Labem

Scale 1: 20 000, Format A3, Date 08/2017





Oo6. Schematic maps of the Nominated Property in the history and different style periods contributing to its multilayer composition Schematic outline of the historic and style layers of the Nominated Property

Scale 1: 20 000, Format A3, Date 08/2017



Layer with the remains of medieval network of roads (the old road from Kladruby nad Labem to Selmice, road to Hlavečník and road to Kolesa and Semín) Baroque layer (sculptures in the landscape, the Chapel of the Exaltation of the Holy Cross, Starý kštít at Selmice, big meadow et Selmice, game keepers house at Kladruby nad Labem)



Layer from the Romantic era (Mošnice, Velká louka Na Jitrech, St Wenceslas and Leopold Church, St Lawrence Church, apple tree alleys at Josefov, the English stable called "Padock", hiding of building behind vegetation) Functionalist layer (International style) (water tower)

LANDSCAPE FOR BREEDING AND TRAINING OF CEREMONIAL CARRIAGE HORSES AT KLADRUBY NAD LABEM

SCHEMATIC MAPS OF THE NOMINATED PROPERTY HISTORIC DEVELOPMENT IN EACH PERIOD

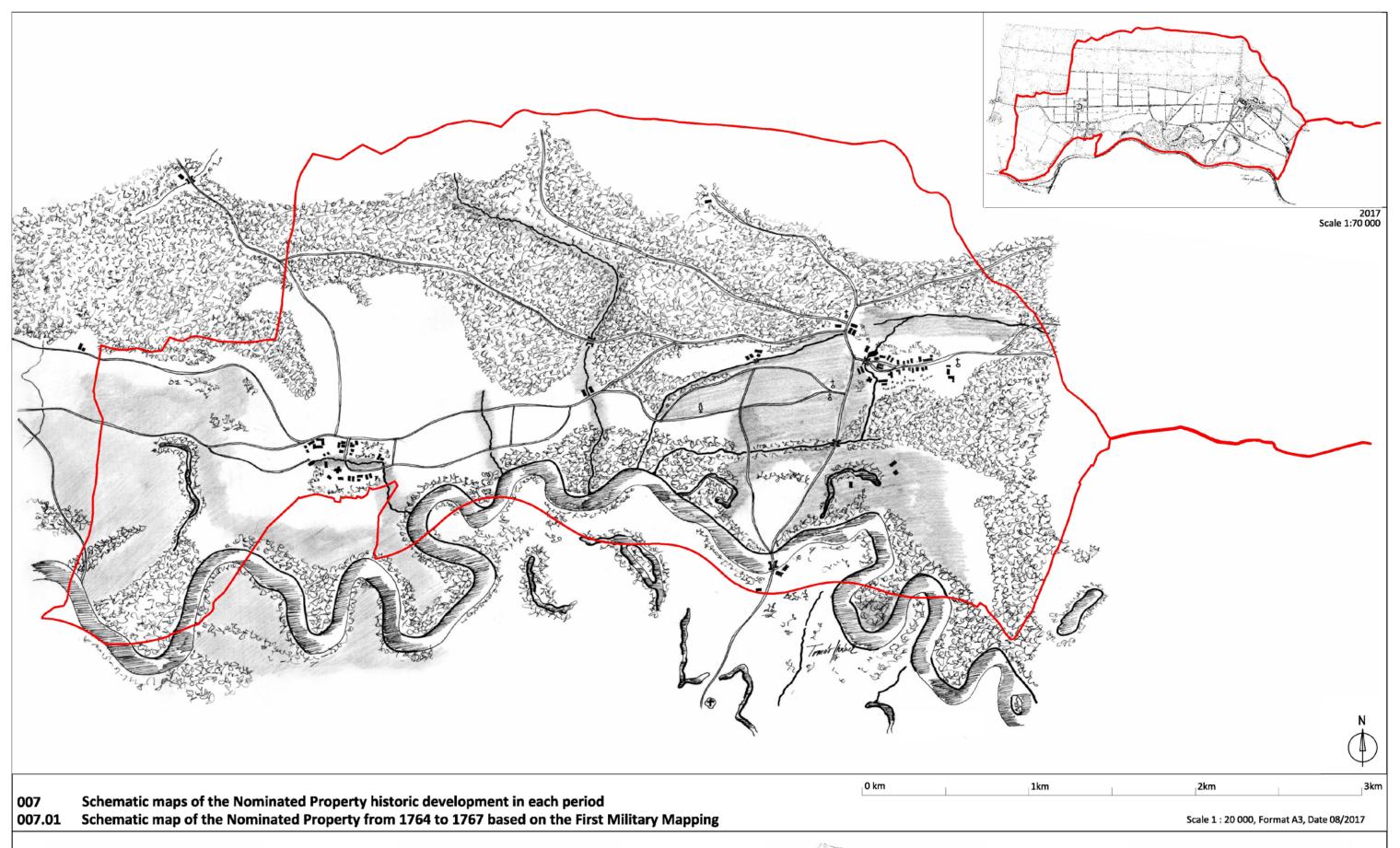
Annex 1 – Maps, plans and schemes of the Nominated Property

CZECH REPUBLIC

2018

List of schematic plans of the historic development of the Nominated Property in each time period:

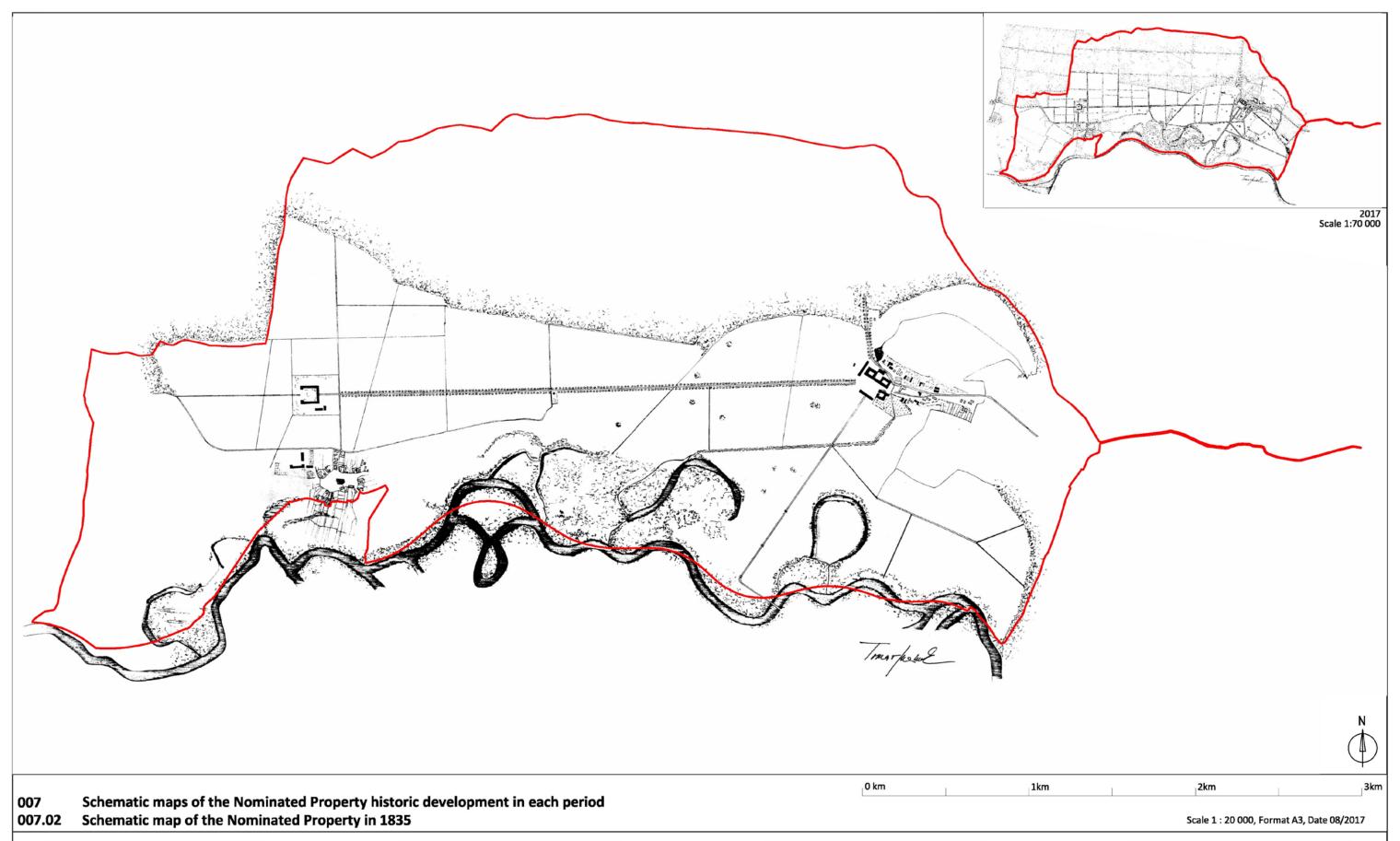
- 007.01 Schematic map of the Nominated Property from1764 to 1767 based on the First Military Mapping
- 007.02 Schematic map of the Nominated Property in 1835
- 007.03 Schematic map of the Nominated Property from 1852 to 1853 based on the Second Military Mapping
- 007.04 Schematic map of the Nominated Property in 1920
- 007.05 Schematic map of the Nominated Property in 2017



to 1767

from 1852 to 1853

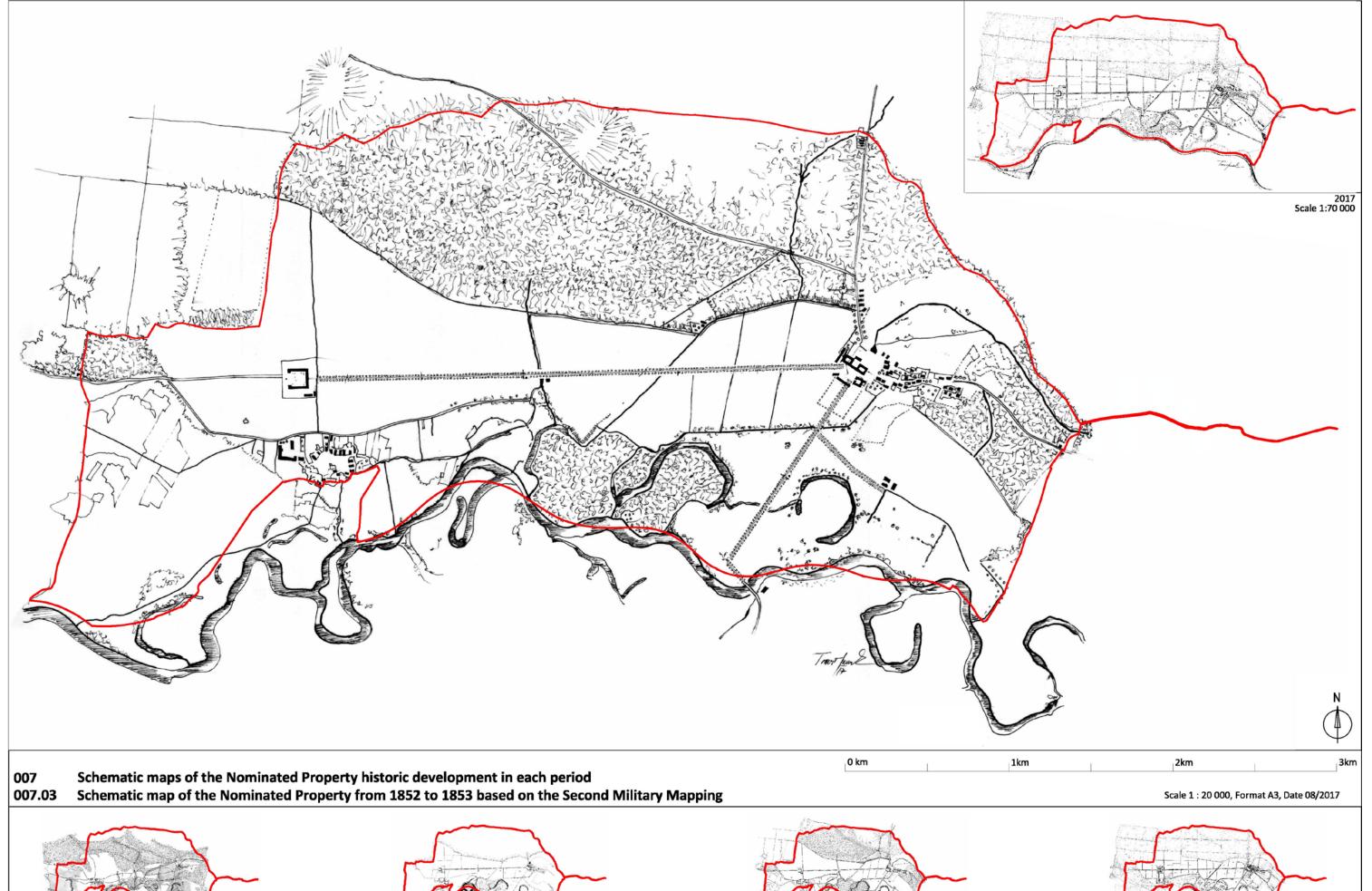
in 1920



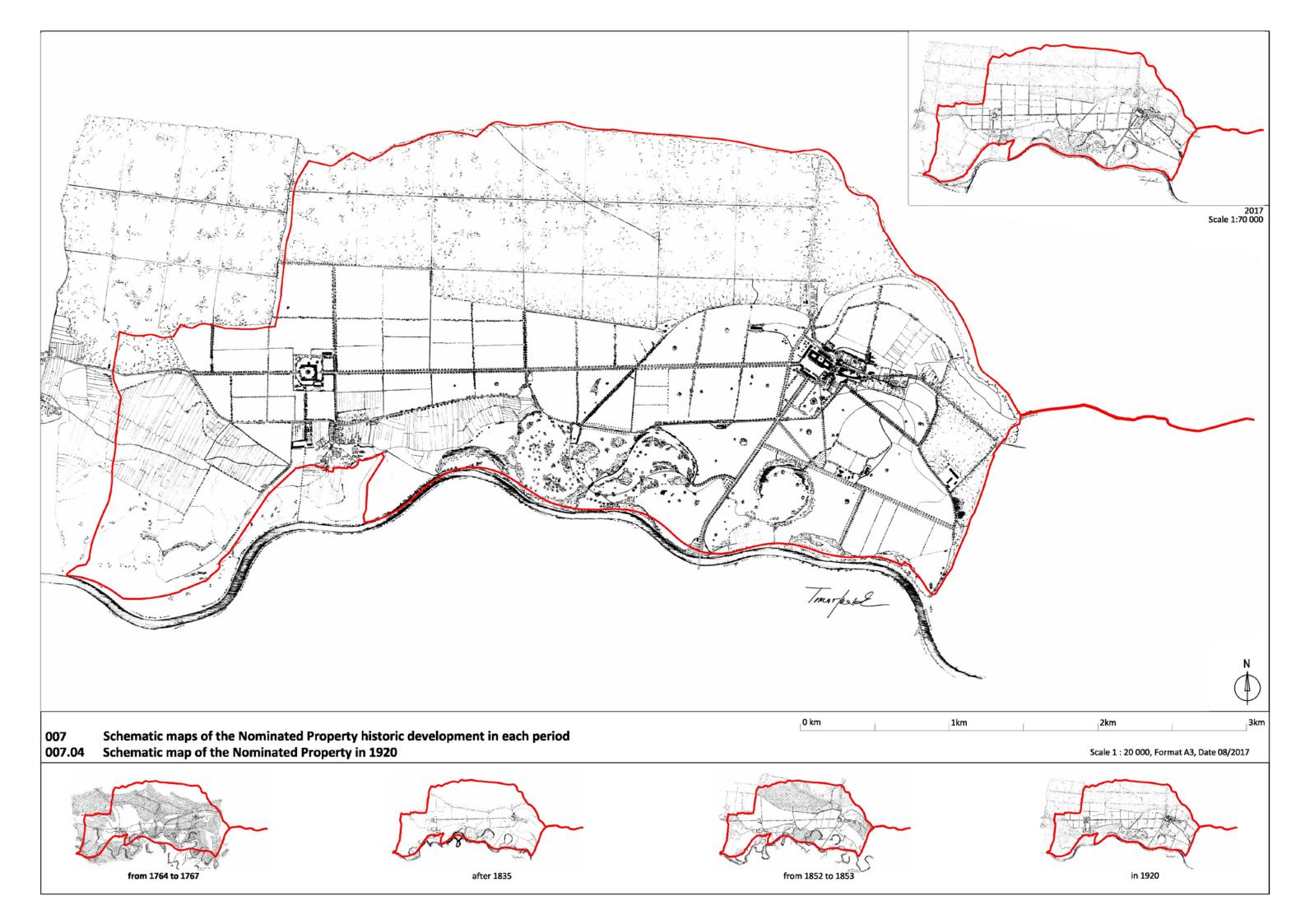
764 to 1767

from 1852 to 1853


in 1920



in 1920







LANDSCAPE FOR BREEDING AND TRAINING OF CEREMONIAL CARRIAGE HORSES AT KLADRUBY NAD LABEM

1.3 HISTORICAL MAPS AND PLANS OF THE NOMINATED PROPERTY

Annex 1 – Maps, plans and schemes of the Nominated Property

Contents

List of historic maps and plans of the Nominated Property:	74
1 Oldest maps of the Nominated property	77
2 Maps and plans from the 18th century	81
3 Maps and plans from the 19th century	85
4 Mans and plans from the 20th century	97

List of historic maps and plans of the Nominated Property:

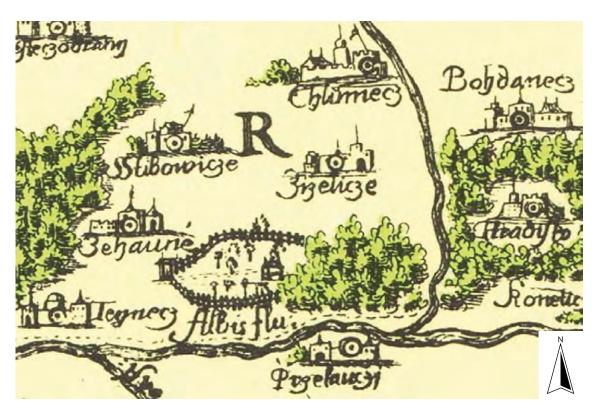
- OO1 Section of Arentin's map of Bohemia New and exact description of the Bohemian Kingdom (Nový a přesný popis Království českého Regni Bohemiae nova et exact adescriptio) published in 1619 by Pave lArentin of Ehrenfeld. The section provides a schematic rendering of Kladruby Deer Park. Central Archives of Land Surveying and Registry.
- OO2 Pardubice Estate map by Georg Matthäus Vischerfrom 1688 rendering besides others the Imperial Court Stud Farm at Klaruby nad Labem with gardens and landscape. Maps Collection, Charles University, Faculty of Natural Sciences.
- OO3 Section of the Pardubice Estate map by Georg Matthäus Vischer from 1688 is the oldest known rendering of the Kladruby nad Labem farmstead. The veduta renders the Imperial Manor House with the church surrounded by gardens, the courtyard with stables, residential buildings and the cultural landscape. Maps Collection, Charles University, Faculty of Natural Sciences.
- OO4 Section of Pardubice Estate map by Georg Matthäus Vischer from 1688 schematically rendering the landscape situation of the Stud Farm (Gestütgarten) between Semín and Selmice villages. Maps Collection, Charles University, Faculty of Natural Sciences.
- O05 Section of Jan Kryštof Müller's map of Bohemia from 1720. The section renders the Kladruby Stud Farm (Gestüdhof) and the pastures near Selmice. Maps Collection, the Institute of History of the Czech Academy of Sciences.
- Map of the Kladruby nad Labem farmstead from the 1730s rendering the farmstead after its reconstruction in High Baroque stylewas completed. Prague Castle Archive.
- OO7 Section of a map from the first military mapping (1764–1768) rendering the landscape between Kladruby nad Labem and Selmice villages with the farmsteads. Österreichisches Staatsarchiv.
- O08 Set of maps by Antonín Felix Zástěra from 1771–1777 rendering in detail the landscape situation in the 2nd half of 18th century covering an area identical with the Nominated Property. Regional branch of the State Archive, Zámrsk.
- Oo9 Section of a map from the set of maps by Antonín Felix Zástěra from 1771–1777 rendering in detail the situation of the Selmice farmstead in the 2nd half of 18th century. Regional branch of the State archive, Zámrsk.
- O10 Section of a map from the set of maps by Antonín Felix Zástěra from 1771–1777 rendering in detail the situation of Kladruby nad Labem farmstead in the 2nd half of 18th century. Regional branch of the State Archive, Zámrsk.
- O11 Plan of the Kladruby nad Labem farmstead from 1772. It is the only evidence of the appearance of the farmstead with the buildings (Imperial Manor house, church, stables and residential buildings) restored after the catastrophic fire. National Archive.
- O12 Section of a layout plan of the Kladruby nad Labem farmstead from approximately 1829.

 National Archive.
- O13 Stud Farm plan by Louis Montoyer from 1830. The plan drawn at the time of the Classicist reconstruction of the Kladruby nad Labem farmstead and construction of the Františkov farmstead renders clearly the basic concept of the landscape arrangement. National Archive.

- O14 Plan of the stables front face in Kladruby nad Labem by Mauritz Jahn from 1823. An example from the extensive set of archive documents illustrating the Classicist reconstruction of the farmstead. National Archive.
- O15 Ground plan of the Kladruby nad Labem stables by Louis Montoyer from 1830. An example from the extensive set of archive documents illustrating the Classicist reconstruction of the farmstead. National Archive.
- O16 Louis Montoyer's design of the main stables' facades at the Kladruby nad Labem farmstead from 1830. An example from the extensive set of archive documents illustrating the Classicist reconstruction and completion of the farmstead. National Archive.
- O17 Mauritz Jahn's plan of the Františkov farmstead construction from 1828. Floor plan of the granary, trusses above the stables, cross-sections of the buildings and the front facade. An example from the extensive set of archive documents illustrating the Classicist reconstruction of the farmstead. National Archive.
- O18 Stud Farm map rendering the landscape arrangement in the neighbourhood of the Kladruby nad Labem and Františkov farmsteads by Mauritz Jahn from 1835. National Archive.
- O19 Section of the above map by Mauritz Jahn from 1835. Perspective view of the Františkov farmstead from the north-west. National Archive.
- O20 Section of a map from the second military mapping (1835–1852) rendering the landscape between the Kladruby nad Labem and Františkov farmsteads and their immediate surroundings. Österreichisches Staatsarchiv.
- O21 Stable Cadastre map (*Franziszeischer Kataster*) copy of the Stable Cadastre indicative sketches of Kladruby Imperial Stud Farm from 1839. The map renders the landscape composition with the individual farmsteads. Regional branch of the State Archive, Zámrsk.
- O22 Section of the Stable Cadastre indicative sketch of the Kladruby Imperial Stud Farm from 1839. The section renders the situation of buildings in the Kladruby nad Labem farmstead and in the immediate neighbourhood. Regional branch of the State Archive, Zámrsk.
- O23 Section of the Stable Cadastre indicative sketch of Kladruby Imperial Stud Farm from 1839. The section depicts the situation of the Františkov farmstead buildings and immediate neighbourhood. Regional branch of the State Archive, Zámrsk.
- Wenzl Herran's map of plots of the Kladruby, Františkov and Josefov farmsteads constituting the Imperial Court Stud Farm in Kladruby nad Labem from 1855. National Archive.
- Map of plots, farmsteads and forests of the Court Stud Farm at Kladruby nad Labem from 1856. National Archive.
- O26 Section of a map from the third military mapping (1869–1885) rendering the landscape arrangement, all three farmsteads with stables (Kladruby nad Labem, Františkov and Josefov), including pheasantry located in today's Landscaped park of Mošnice in the southern section of the farmstead. Collection of Maps, Charles University, Faculty of Natural Sciences.
- O27 Plan of water management system (irrigation and drainage canals of Kladrubský náhon in the Stud Farm landscape) by Boleslav Trojan from 1876. National Archive.
- O28 Plan of the irrigation system of the Kladruby nad Labem meadows and pastures by Boleslav Trojan from 1875. District branch of State Archive, Pardubice.
- O29 Site plan of the Kladruby nad Labem and Josefov farmsteads by Vladimír Hofbauer from approximately 1880. National Archive.

- O30 Site plan of the Františkov farmstead by Vladimír Hofbauer from approximately 1880. National Archive.
- 031 Site plan of Kladruby nad Labem farmstead from 1900. National Archive.
- O32 Site plan of Františkov farmstead from 1900. National Archive.
- O33 Site plan of Kladruby nad Labem farmstead from 1900. National Archive.
- O34 Design of landscape modifications from 1893 drafted by Vladimír Hofbauer, the brother of Frantz Hofbauer, the stud farm manager. The proposed "English garden look" of the landscape was adopted only in the form of clumps in the pastures. In the same period the work on the Mošnice Landscaped Park started under the supervision of Anton Umlauf, the Court Director from Hofburg and a member of the Royal Dendrological Society. Regional branch of the State Archive, Zámrsk.
- Project for canalisation of the Elbe south of Kladruby nad Labem from 1910. Regional branch of the State Archive, Zámrsk.
- O36 Project of the road to the new bridge across the Elbe bypassing Kladruby nad Labem farmstead from 1923. Regional branch of the State Archive, Zámrsk.

1 The oldest maps of the Nominated Property



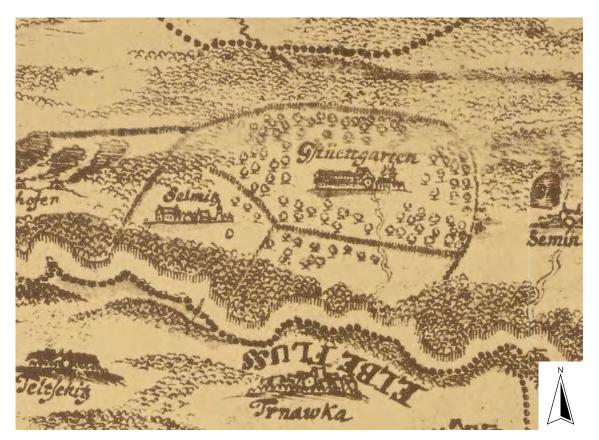
OO1 Section of Arentin's map of Bohemia *New and exact description of the Bohemian Kingdom*(Nový a přesný popis Království českého – Regni Bohemiae nova et exact adescriptio) published in 1619 by Pave lArentin of Ehrenfeld. The section provides a schematic rendering of Kladruby Deer Park. Central Archives of Land Surveying and Registry.



OO2 Pardubice Estate map by Georg Matthäus Vischerfrom 1688 rendering besides others the Imperial Court Stud Farm at Klaruby nad Labem with gardens and landscape. Maps Collection, Charles University, Faculty of Natural Sciences.



OO3 Section of the Pardubice Estate map by Georg Matthäus Vischer from 1688 is the oldest known rendering of the Kladruby nad Labem farmstead. The veduta renders the Imperial Manor House with the church surrounded by gardens, the courtyard with stables, residential buildings and the cultural landscape. Maps Collection, Charles University, Faculty of Natural Sciences.

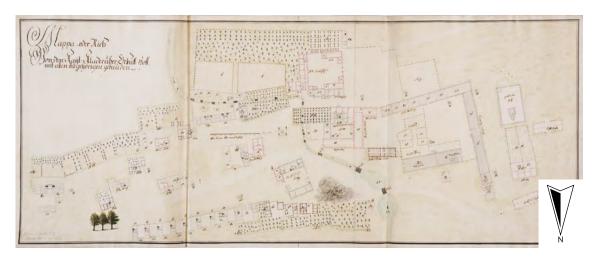


OO4 Section of Pardubice Estate map by Georg Matthäus Vischer from 1688 schematically rendering the landscape situation of the Stud Farm (Gestütgarten) between Semín and Selmice villages. Maps Collection, Charles University, Faculty of Natural Sciences.

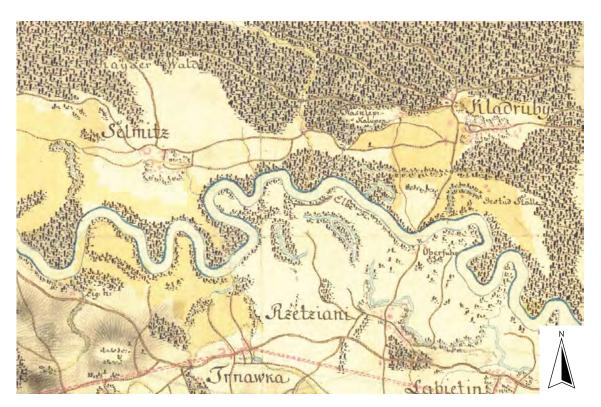


O05 Section of Jan Kryštof Müller's map of Bohemia from 1720. The section renders the Kladruby Stud Farm (Gestüdhof) and the pastures near Selmice. Maps Collection, the Institute of History of the Czech Academy of Sciences.

2. Maps and plansfrom the 18th century



Map of the Kladruby nad Labem farmstead from the 1730s rendering the farmstead after its reconstruction in High Baroque stylewas completed. Prague Castle Archive.



OO7 Section of a map from the first military mapping (1764–1768) rendering the landscape between Kladruby nad Labem and Selmice villages with the farmsteads.

Österreichisches Staatsarchiv.



O08 Set of maps by Antonín Felix Zástěra from 1771–1777 rendering in detail the landscape situation in the 2nd half of 18th century covering an area identical with the Nominated Property. Regional branch of the State Archive, Zámrsk.

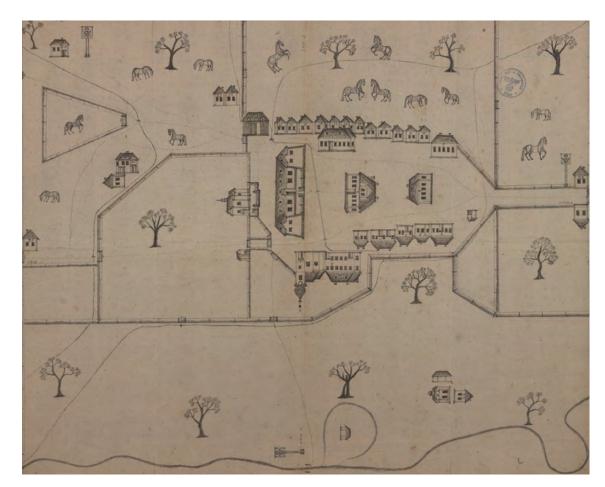


OO9 Section of a map from the set of maps by Antonín Felix Zástěra from 1771–1777 rendering in detail the situation of the Selmice farmstead in the 2nd half of 18th century.

Regional branch of the State archive, Zámrsk.

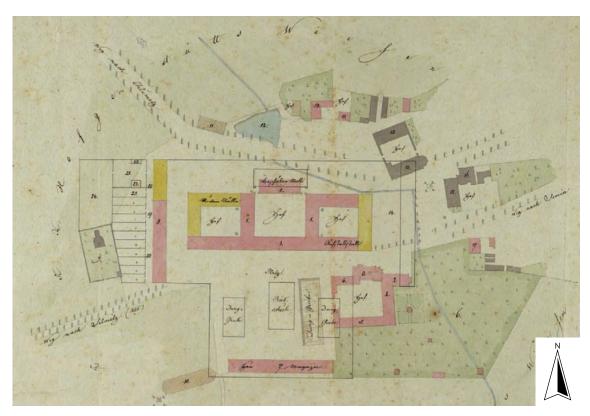


O10 Section of a map from the set of maps by Antonín Felix Zástěra from 1771–1777 rendering in detail the situation of Kladruby nad Labem farmstead in the 2nd half of 18th century. Regional branch of the State Archive, Zámrsk.

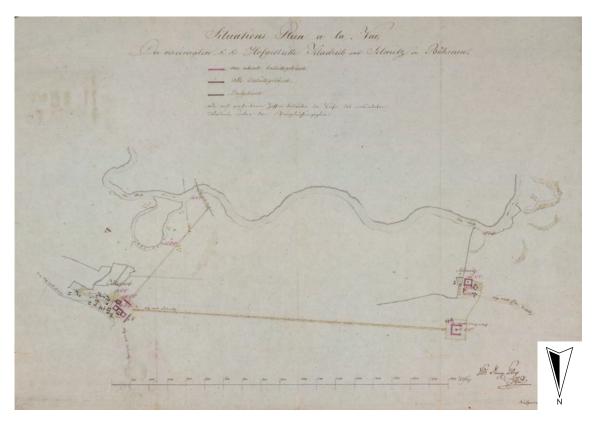


O11 Plan of the Kladruby nad Labem farmstead from 1772. It is the only evidence of the appearance of the farmstead with the buildings (Imperial Manor house, church, stables and residential buildings) restored after the catastrophic fire. National Archive.

3 Maps and plans from the 19th century




O12 Section of a layout plan of the Kladruby nad Labem farmstead from approximately 1829. National Archive.




O13 Stud Farm plan by Louis Montoyer from 1830. The plan drawn at the time of the Classicist reconstruction of the Kladruby nad Labem farmstead and construction of the Františkov farmstead renders clearly the basic concept of the landscape arrangement. National Archive.




O14 Plan of the stables front face in Kladruby nad Labem by Mauritz Jahn from 1823. An example from the extensive set of archive documents illustrating the Classicist reconstruction of the farmstead. National Archive.



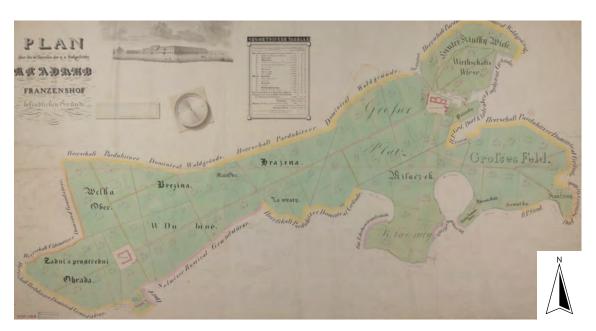
O15 Ground plan of the Kladruby nad Labem stables by Louis Montoyer from 1830. An example from the extensive set of archive documents illustrating the Classicist reconstruction of the farmstead. National Archive.



O16 Louis Montoyer's design of the main stables' facades at the Kladruby nad Labem farmstead from 1830. An example from the extensive set of archive documents illustrating the Classicist reconstruction and completion of the farmstead. National Archive.



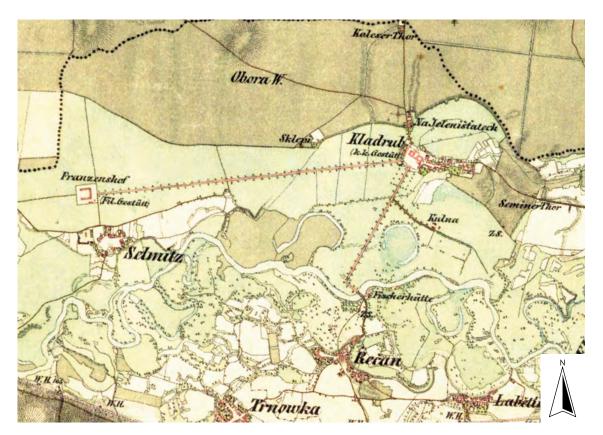
Mauritz Jahn's plan of the Františkov farmstead construction from 1828. Floor plan of the granary, trusses above the stables, cross-sections of the buildings and the front facade. An example from the extensive set of archive documents illustrating the Classicist reconstruction of the farmstead. National Archive.



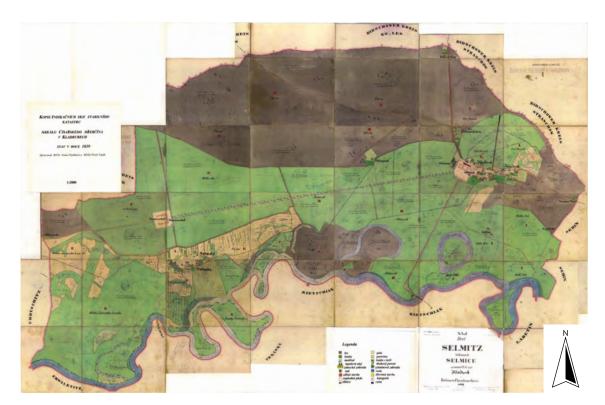
O18 Stud Farm map rendering the landscape arrangement in the neighbourhood of the Kladruby nad Labem and Františkov farmsteads by Mauritz Jahn from 1835. National Archive.



O19 Section of the above map by Mauritz Jahn from 1835. Perspective view of the Františkov farmstead from the north-west. National Archive.



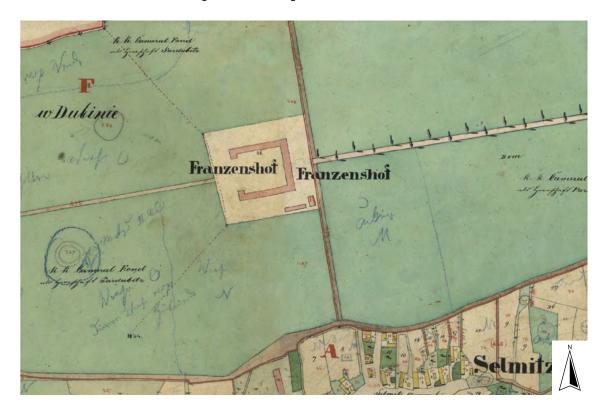
O20 Section of a map from the second military mapping (1835–1852) rendering the landscape between the Kladruby nad Labem and Františkov farmsteads and their immediate surroundings. Österreichisches Staatsarchiv.



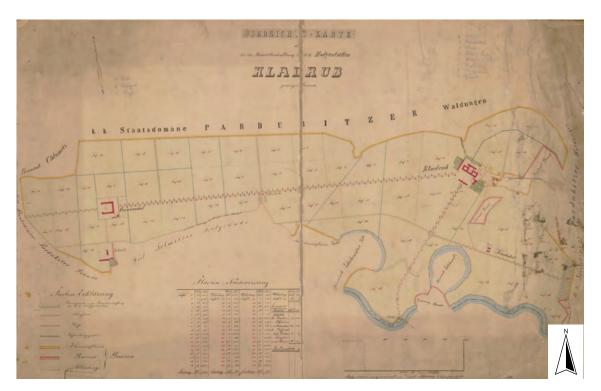
O21 Stable Cadastre map (*Franziszeischer Kataster*) – copy of the Stable Cadastre indicative sketches of Kladruby Imperial Stud Farm from 1839. The map renders the landscape composition with the individual farmsteads. Regional branch of the State Archive, Zámrsk.



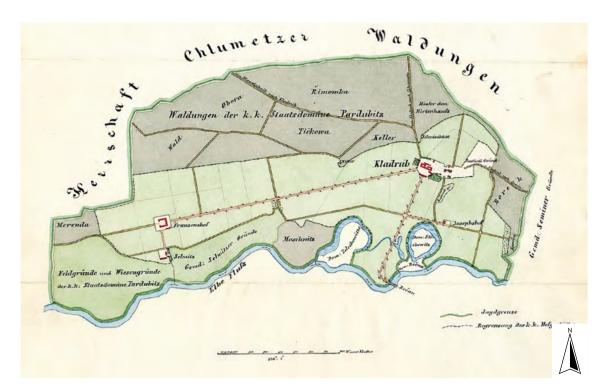
Section of the Stable Cadastre indicative sketch of the Kladruby Imperial Stud Farm from 1839. The section renders the situation of buildings in the Kladruby nad Labem farmstead and in the immediate neighbourhood. Regional branch of the State Archive, Zámrsk.



O23 Section of the Stable Cadastre indicative sketch of Kladruby Imperial Stud Farm from 1839. The section depicts the situation of the Františkov farmstead buildings and immediate neighbourhood. Regional branch of the State Archive, Zámrsk.



Wenzl Herran's map of plots of the Kladruby, Františkov and Josefov farmsteads constituting the Imperial Court Stud Farm in Kladruby nad Labem from 1855. National Archive.



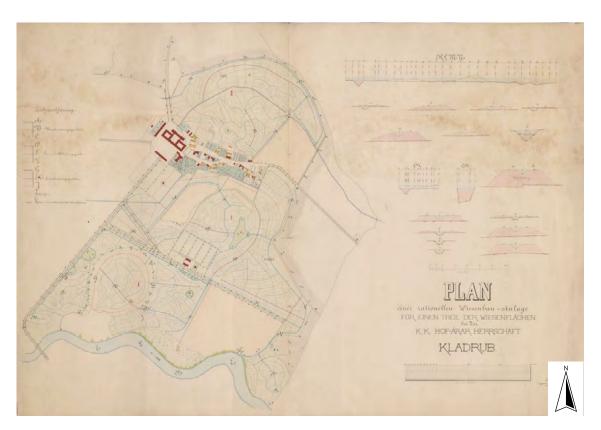
Map of plots, farmsteads and forests of the Court Stud Farm at Kladruby nad Labem from 1856. National Archive.



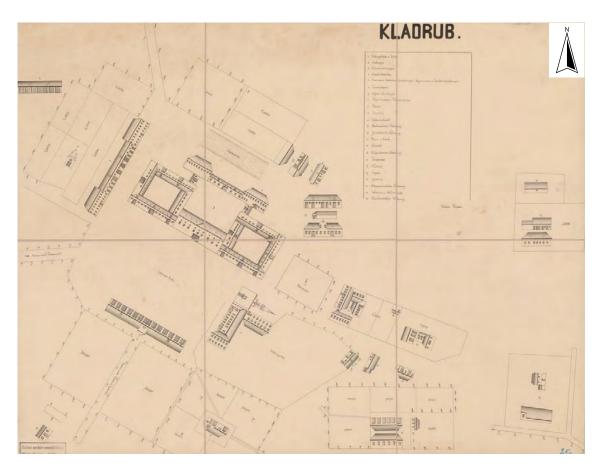
O26 Section of a map from the third military mapping (1869–1885) rendering the landscape arrangement, all three farmsteads with stables (Kladruby nad Labem, Františkov and Josefov), including pheasantry located in today's Landscaped park of Mošnice in the southern section of the farmstead. Collection of Maps, Charles University, Faculty of Natural Sciences.



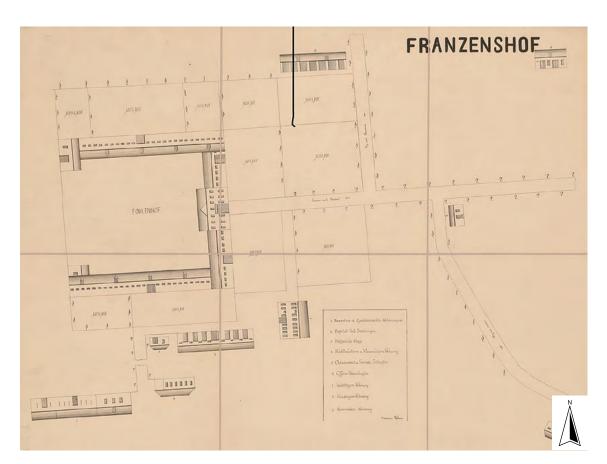
O27 Plan of water management system (irrigation and drainage canals of Kladrubský náhon in the Stud Farm landscape) by Boleslav Trojan from 1876. National Archive.



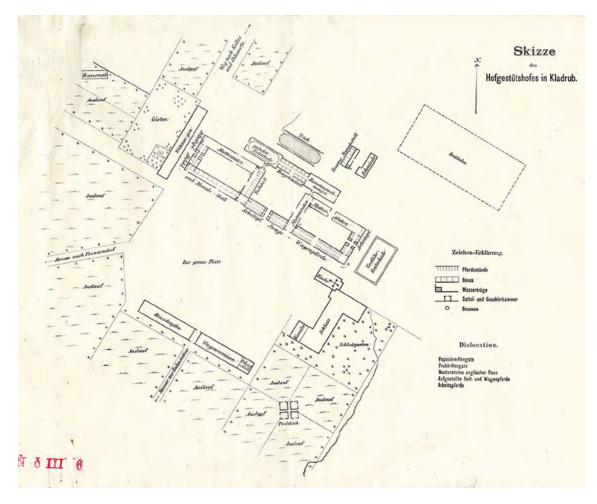
O28 Plan of the irrigation system of the Kladruby nad Labem meadows and pastures by Boleslav Trojan from 1875. District branch of State Archive, Pardubice.



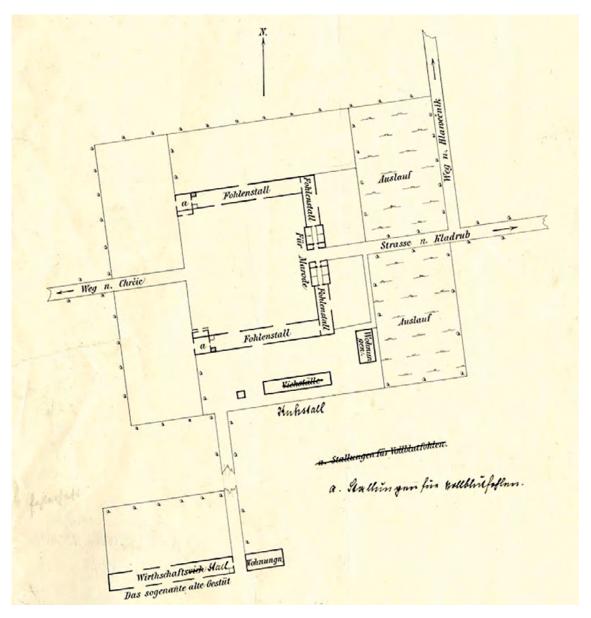
O29 Site plan of the Kladruby nad Labem and Josefov farmsteads by Vladimír Hofbauer from approximately 1880. National Archive.



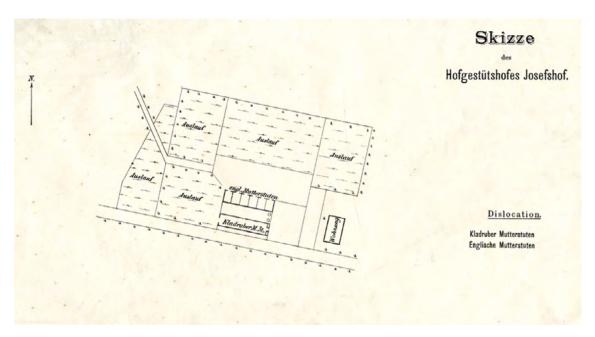
O30 Site plan of the Františkov farmstead by Vladimír Hofbauer from approximately 1880. National Archive.



031 Site plan of Kladruby nad Labem farmstead from 1900. National Archive.



032 Site plan of Františkov farmstead from 1900. National Archive.

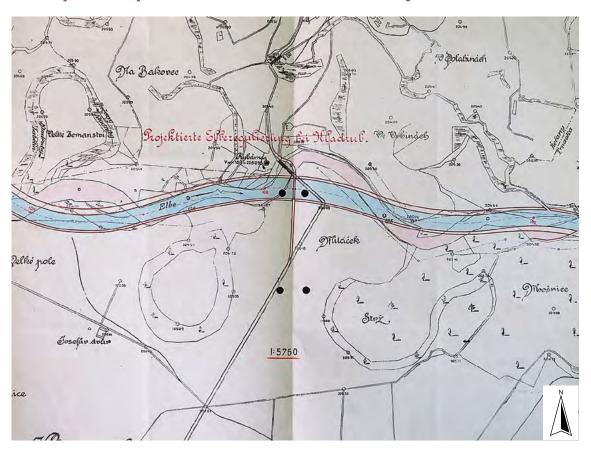


033 Site plan of Kladruby nad Labem farmstead from 1900. National Archive.




Design of landscape modifications from 1893 drafted by Vladimír Hofbauer, the brother of Frantz Hofbauer, the stud farm manager. The proposed "English garden look" of the landscape was adopted only in the form of clumps in the pastures. In the same period the work on the Mošnice Landscaped Park started under the supervision of Anton Umlauf, the Court Director from Hofburg and a member of the Royal Dendrological Society. Regional branch of the State Archive, Zámrsk.

4 Maps and plansfrom the 20th century



O35 Project for canalisation of the Elbe south of Kladruby nad Labem from 1910. Regional branch of the State Archive, Zámrsk.



O36 Project of the road to the new bridge across the Elbe bypassing Kladruby nad Labem farmstead from 1923. Regional branch of the State Archive, Zámrsk.

